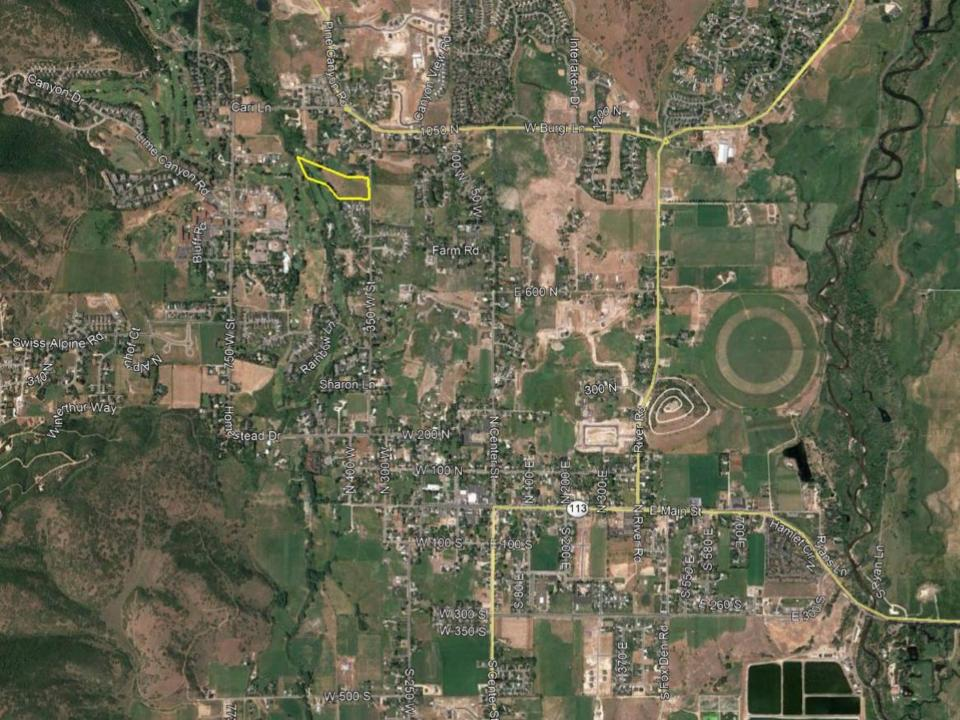
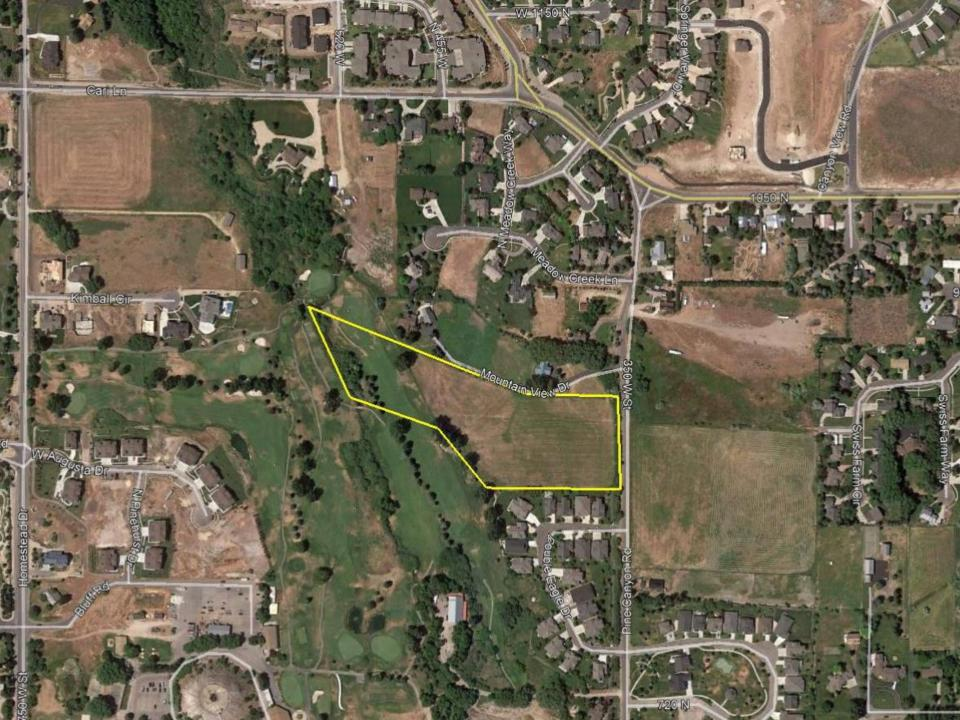
HUNTLEIGH WOODS

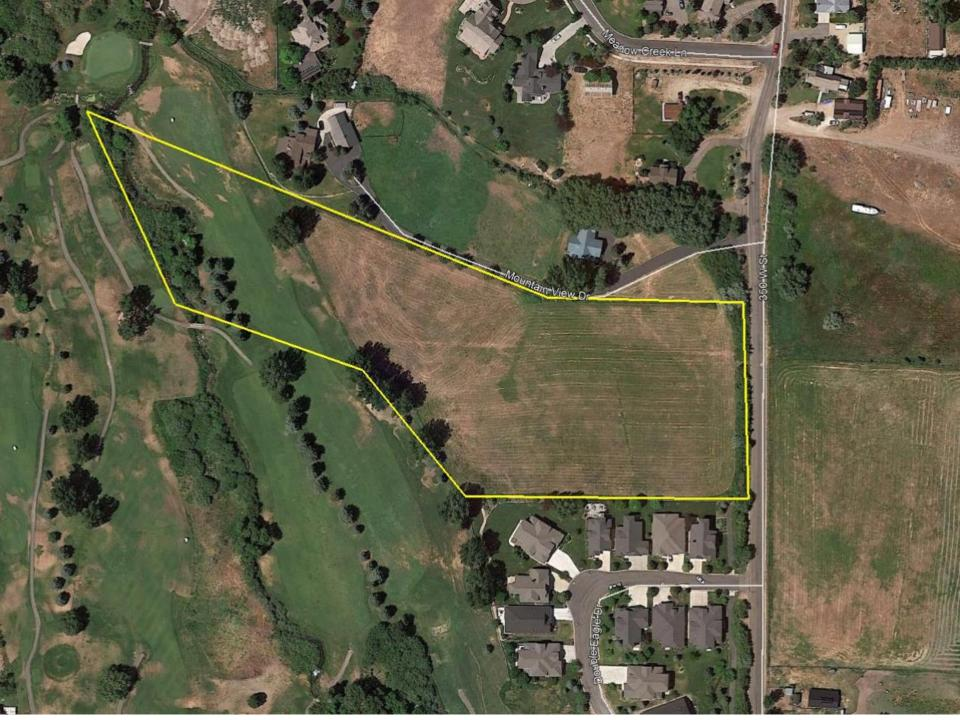
FINAL

LAND USE SUMMARY

- 8.1 acres
- R-1-15 zone
- 9 lots
- Public road
- 100' foot setback from Pine Canyon
- Public trail along Pine Canyon Road
- Homestead Golf Course
- Sensitive Lands





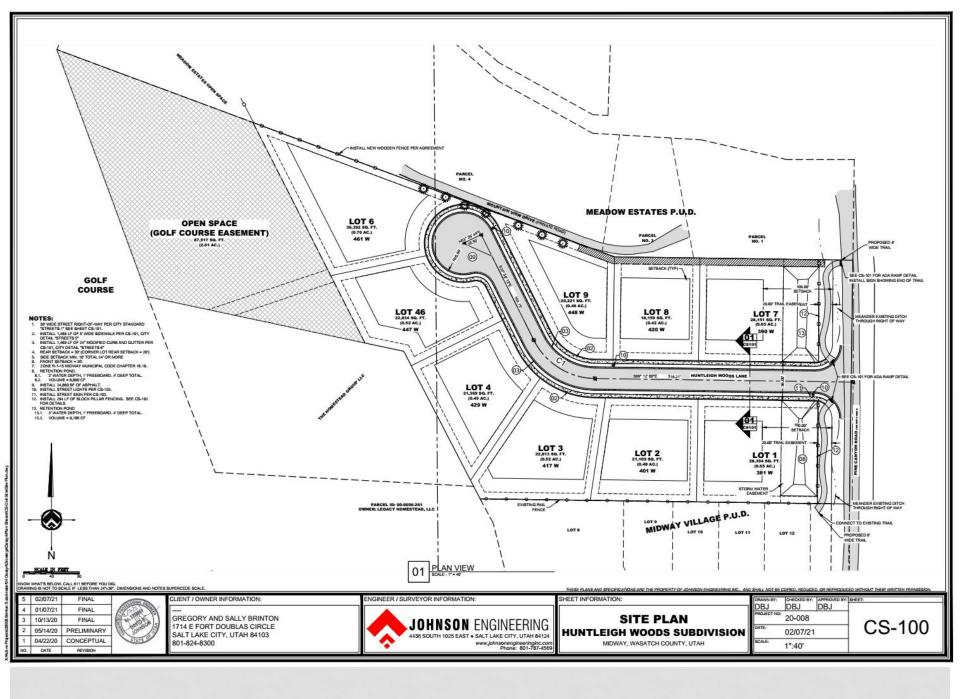


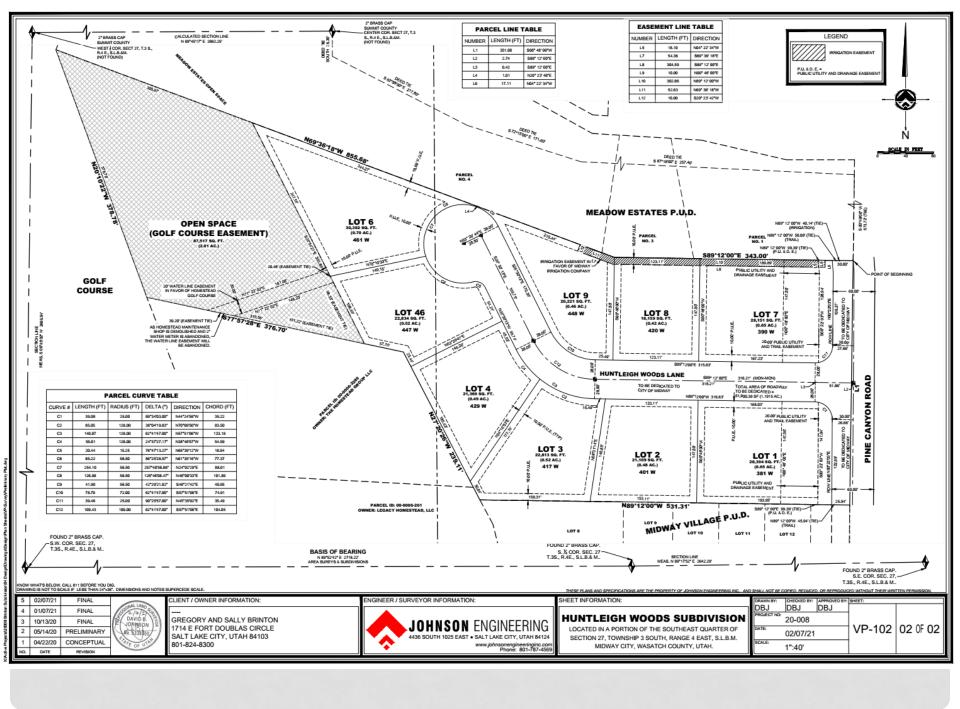


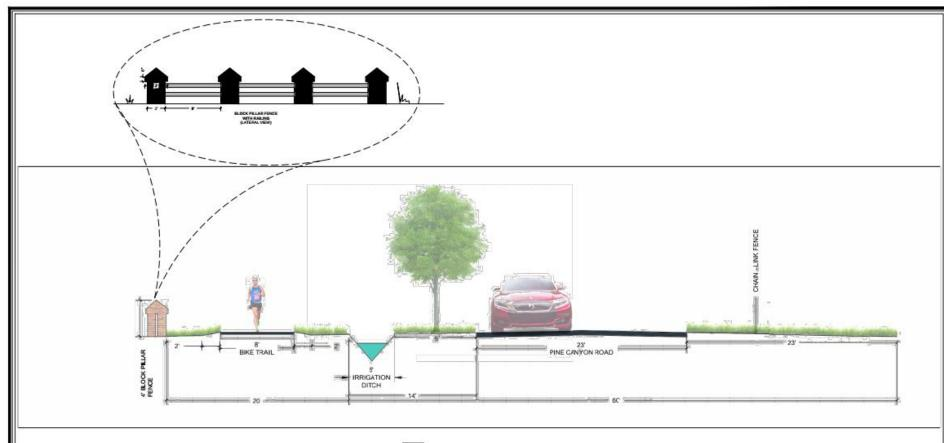












01 PINE CANYON ROAD X-SECTION OPTION A

OWWHAT'S BELOW, CALL 811 SEFORE YOU DIG. ANNING IS NOT TO SCALE IF LESS THAN SMORP, DIMENSIONS AND NOTES SUPERCEDE SCALE.

5 02/07/21 FINAL 4 01/07/21 FINAL 3 10/13/20 FINAL 2 05/14/20 PRELIMINARY 1 04/22/20 CONCEPTUAL CLIENT / OWNER INFORMATION:
---GREGORY AND SALLY BRINTON
1714 E FORT DOUBLAS CIRCLE
SALT LAKE CITY, UTAH 84103
801-824-8300

JOHNSON ENGINEERING
4436 SOUTH 1025 EAST + SALT LAKE CITY, UTAH 84124
www.johnschengingenspine
Phone: 801-787-4589

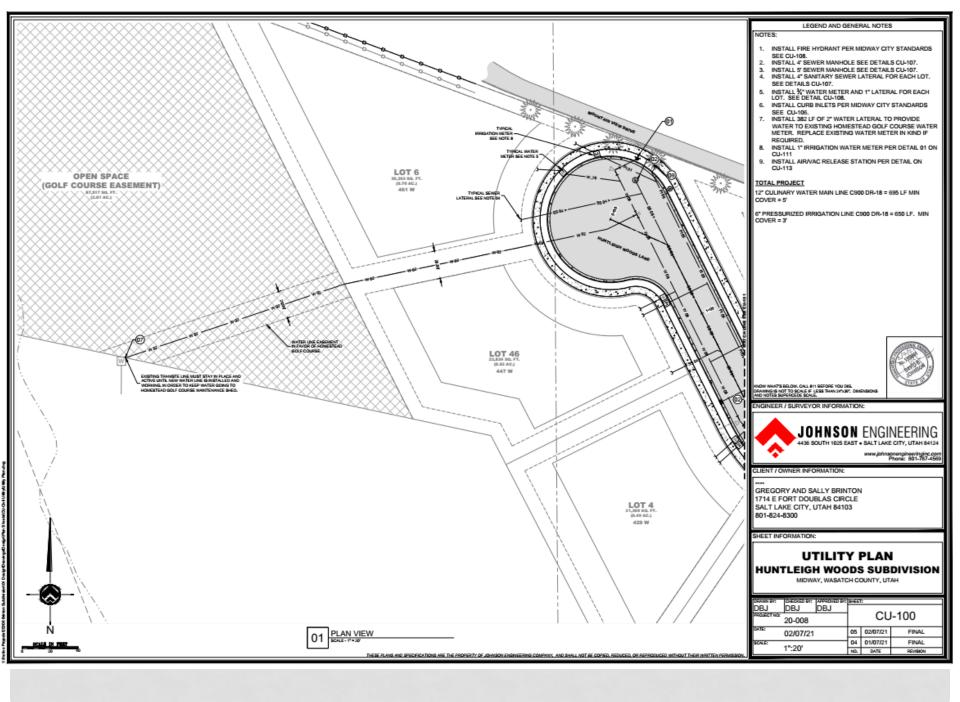
PINE CANYON ROAD CROSS
SECTIONS
HUNTLEIGH WOODS SUBDIVISION
MIDWAY, WASATCH COUNTY, UTAH

٦	DBJ	DBJ	DBJ	
1	20-008			
	SAYE:	02/07/21		
	SCALE:	NO SCALE		

CS-102

DISCUSSION ITEMS

- Sensitive lands
 - Floodplain
 - Zone AE & X
 - Located entirely in open space
- Existing culinary water line
 - Must be relocated
- Open space
 - 1.22 acre required
 - 2.01 acres provided
- 100' Setback from Pine Canyon Road
 - Setback for all structures
 - Will be noted on the plat



Wasatch County Web Map



WATER BOARD RECOMMENDATION

- 8.1-acre parcel
 - Area of parcel
 - 352,836 sq. ft.
 - Lots 213,444 sq. ft (4.9 acres)
 - Impervious area for lots
 - 72,000 sq. ft. (9 x 8,000)
 - Irrigated area
 - Irrigated area of lots 141,444 sq. ft. (3.24 acres)
 - Irrigated open space 87,555.6 sq. ft. (2.01 acres)
 - Park strip (estimation) 7,830 sq. ft. (0.18 acres)
 - Total irrigated acreage
 - $5.43 \times 3 = 16.29$ -acre feet
- 9 culinary connections
 - 7.2-acre feet (9 x .8)
- 23.49-acre feet requirement

PLANNING COMMISSION RECOMMENDATION

• Motion: Commissioner Simons: I make a motion that we recommend approve final approval of a largescale subdivision that will be known as Huntleigh Woods Subdivision. The proposal contains nine lots on 8.1 acres. The property is located at 885 North Pine Canyon Road and is in the R-1-15 zone. We accept findings in the staff report with a condition of the water that is needed for the Homestead will be resolved.

POSSIBLE FINDINGS

- The proposal does meet the intent of the General Plan for the R-1-15 zone
- The proposal does comply with the land use requirements of the R-1-15 zone
- A public trail will be built as part of the subdivision that will benefit members of the community
- 2.01 acres of open space will be created as part of the development