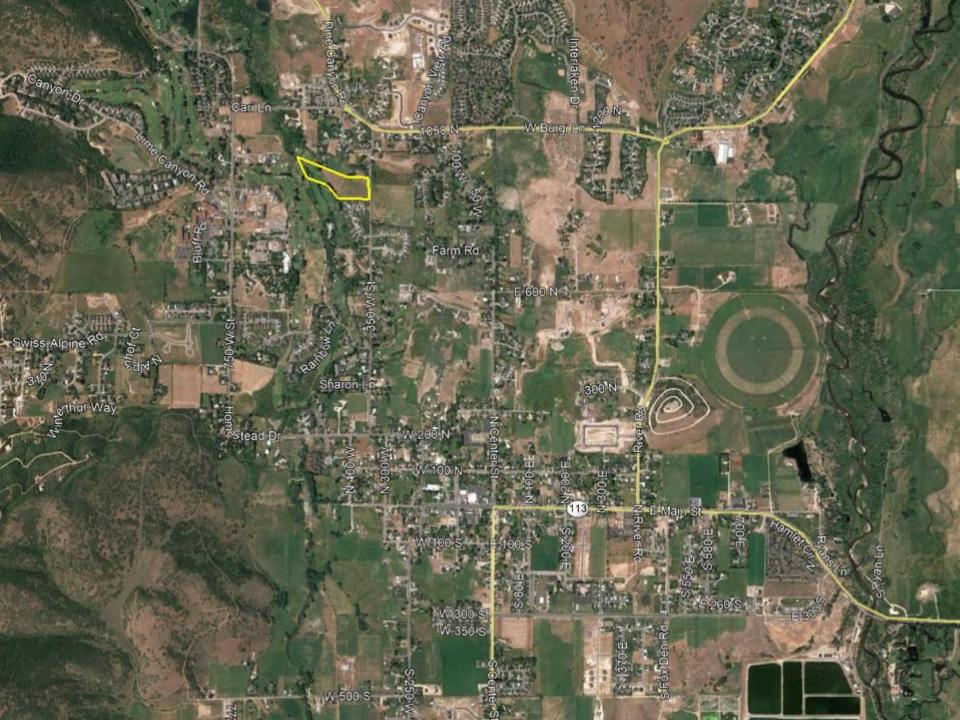
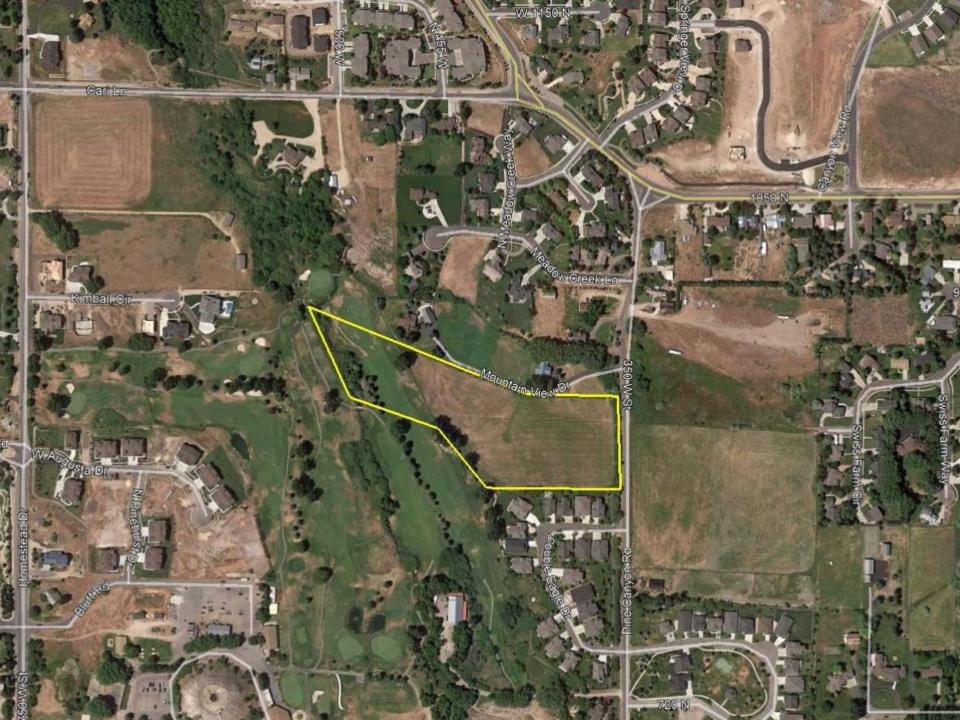
HUNTLEIGH WOODS

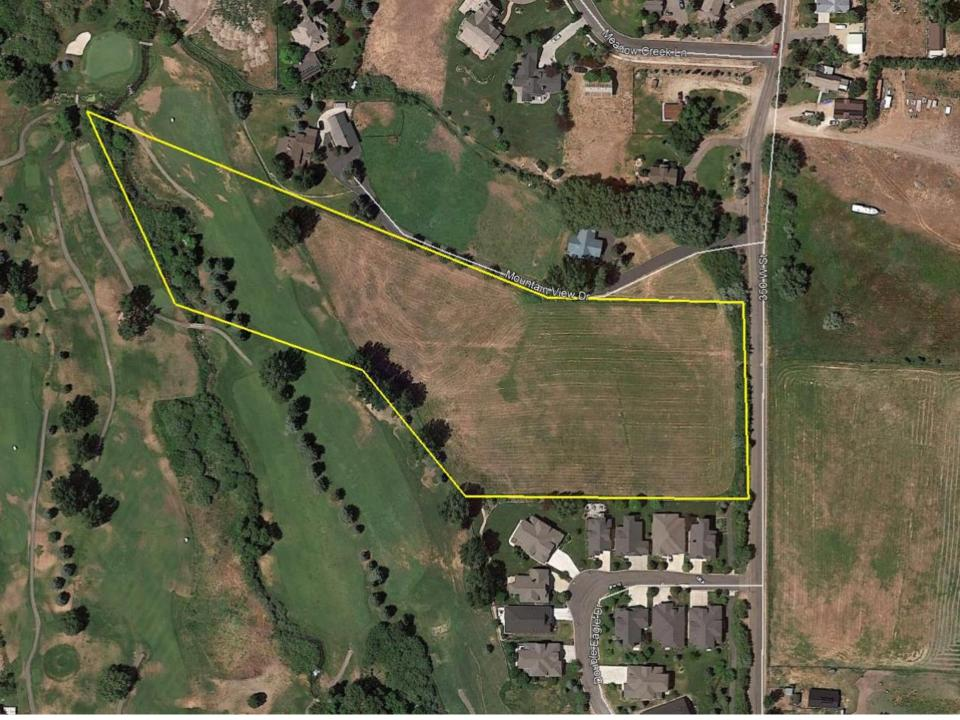
PRELIMINARY


LAND USE SUMMARY


- 8.1 acres
- R-1-15 zone
- 9 lots
- Public road
- 100' foot setback from Pine Canyon
- Public trail along Pine Canyon Road
- Homestead Golf Course








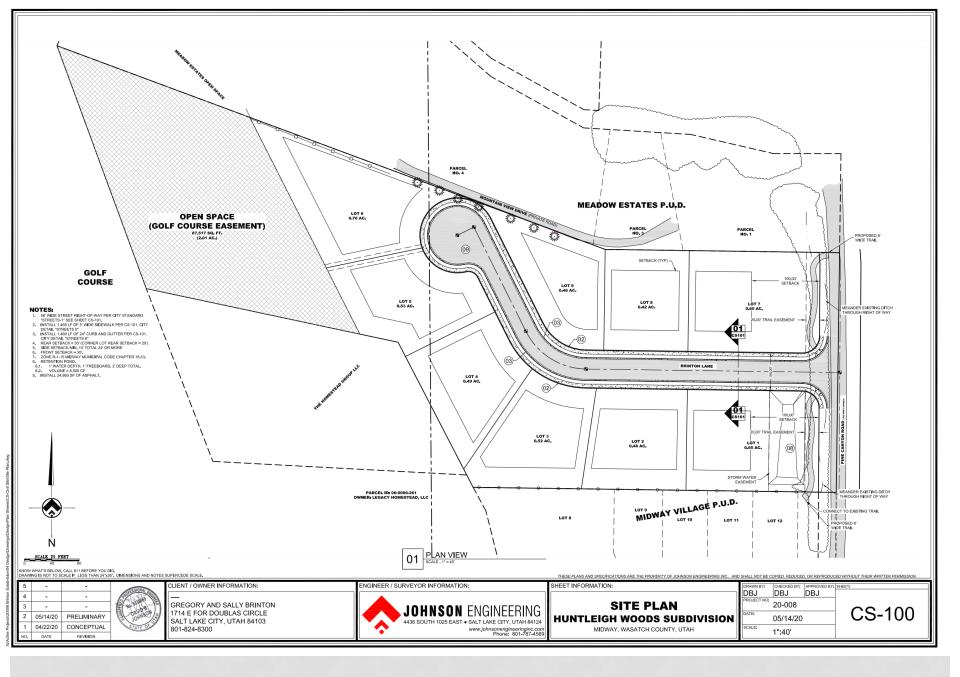


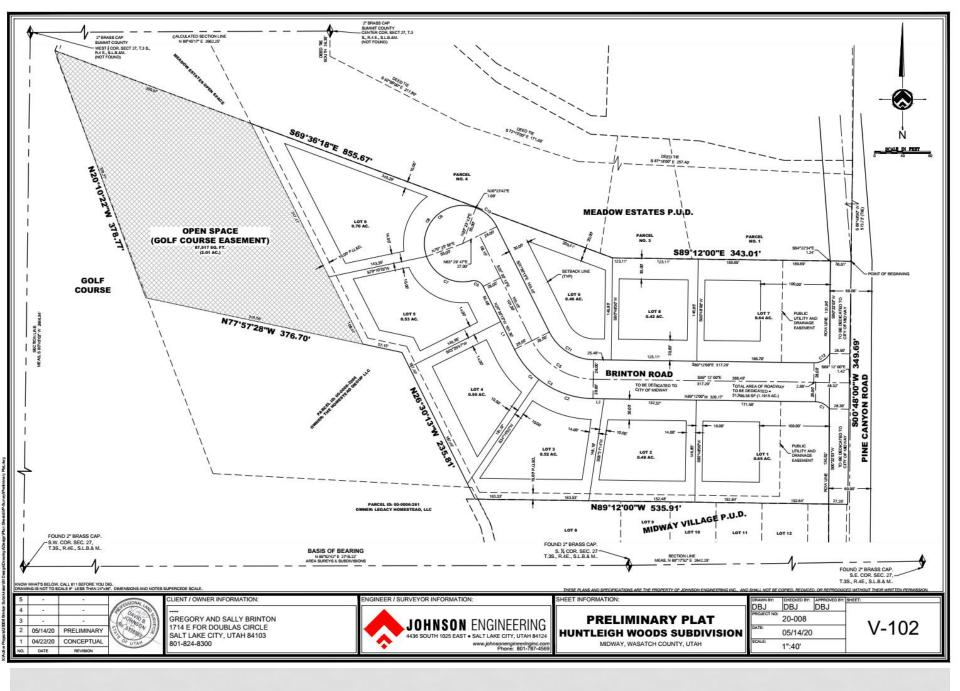


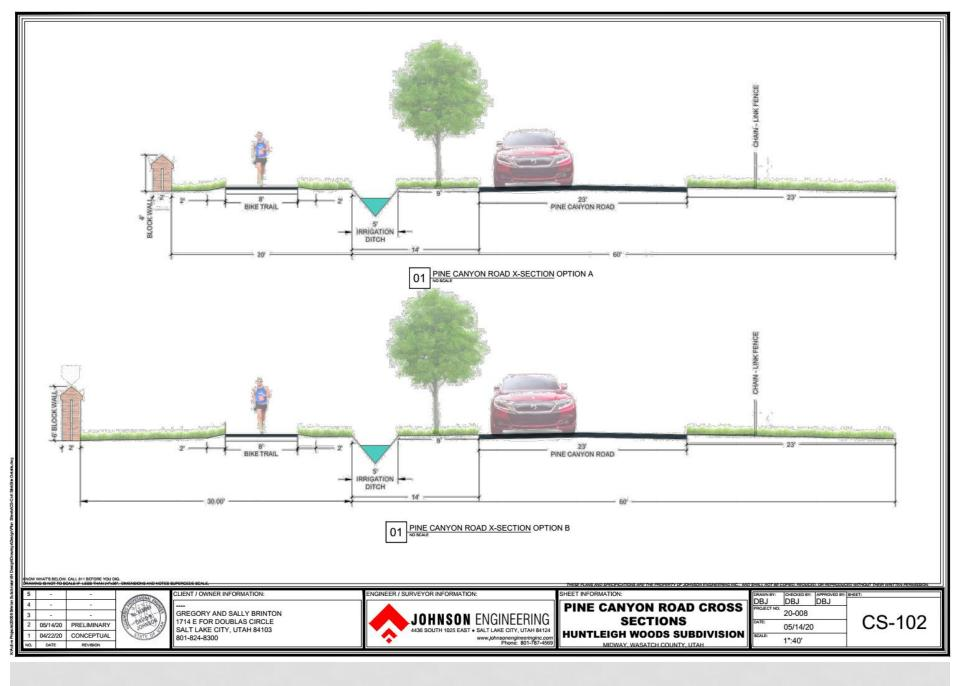






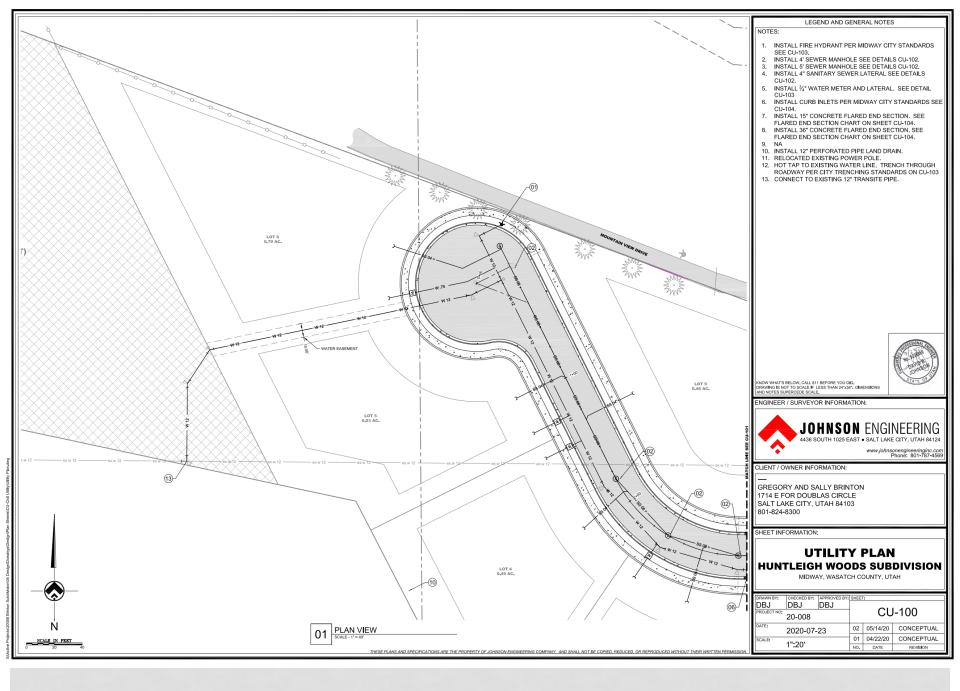







DISCUSSION ITEMS

- Sensitive lands
 - Floodplain
 - Zone AE & X
 - Located entirely in open space
- Existing culinary water line
 - Must be relocated
- Open space
 - 1.22 acre required
 - 2.01 acres provided
- 100' Setback from Pine Canyon Road
 - Setback for all structures
 - Will be noted on the plat



Wasatch County Web Map

Printed: 7/14/2020



WATER BOARD RECOMMENDATION

- 8.1-acre parcel
 - Area of parcel
 - 352,836 sq. ft.
 - Lots 213,444 sq. ft (4.9 acres)
 - Impervious area for lots
 - 72,000 sq. ft. (9 x 8,000)
 - Irrigated area
 - Irrigated area of lots 141,444 sq. ft. (3.24 acres)
 - Irrigated open space 87,555.6 sq. ft. (2.01 acres)
 - Park strip (estimation) 7,830 sq. ft. (0.18 acres)
 - Total irrigated acreage
 - 5.43 x 3 = 16.29-acre feet
- 9 culinary connections
 - 7.2-acre feet (9 x .8)
- 23.49-acre feet requirement

PLANNING COMMISSION RECOMMENDATION

- **Motion:** Commissioner Ream: I make a motion that we recommend preliminary approval of a large-scale subdivision that will be known as Huntleigh Woods Subdivision. The proposal contains nine lots on 8.1 acres. The property is located at 885 North Pine Canyon Road and is in the R-1-15 zone. We incorporate staff findings and conditions of, a plan to supply water to The Homestead's maintenance building is presented and approved by the City Engineer and The Homestead before preliminary approval is granted by the City Council, and prior to presentation to the City Council to have a plan that shows the trail and its relation to the irrigation ditch and to provide the Geo Tech report before presentation City Council Meeting.
- Seconded: Commissioner Simons
- Chairman Nicholas: Any discussion on the motion?
- There was a question about the Geo Tech Report and the plan showing the trail before city council.
- Chairman Nicholas: All in favor.
- Ayes: Commissioners: Ream, McKeon, Whitney, Bouwhuis, Crawford, Garland
- Motion: Passed

POSSIBLE FINDINGS

- The proposal does meet the intent of the General Plan for the R-1-15 zone
- The proposal does comply with the land use requirements of the R-1-15 zone
- A public trail will be built as part of the subdivision that will benefit members of the community
- 2.01 acres of open space will be created as part of the development

PROPOSED CONDITION

 A plan to supply water to The Homestead's maintenance building is presented and approved by the City Engineer and The Homestead before preliminary approval is granted by the City Council.