

CITY COUNCIL MEETING STAFF REPORT

DATE OF MEETING:	August 4, 2024
NAME OF PROJECT:	Old Trace Hollow Annexations, f/k/a Akiteon LLC Annexation
NAME OF APPLICANT:	Akiteon LLC
AGENDA ITEM:	Annexation
ACRES:	3.5 acres
LOCATION OF ITEM:	1221 North Pine Canyon Road, Midway, Utah
PROPOSED ZONING:	RA-1-43

ITEM: 9

The Applicant is petitioning for annexation of a 3.5-acre portion of Wasatch County Parcel ID # 00-0007-5098. The property is in the Midway Growth Boundary, located at approximately 1221 North Pine Canyon Road, Midway, Utah. The proposed zoning for the property is RA-1-43.

BACKGROUND:

A memorandum for further consideration on this item came before the City Council on March 19, 2024. At that time, the applicant sought annexation of the entire 7-acre parcel known as Wasatch County Parcel ID # 00-0007-5098. Due to water and other considerations, the applicant has reduced the request for annexation to the southern 3.5 acres of the property, as set forth in the proposed concept plan and plat attached herewith.

The proposed annexation area falls within Midway's annexation declaration area so the property may be annexed, but the City is under no obligation to annex the property. The Municipal Code requires that numerous issues are analyzed and evaluated before the City considers approving an annexation. Currently, the City boundary runs along the south side of the proposed annexation property area.

The subject property lies contiguous to the corporate limits of Midway City and will not create an incorporated peninsula, so annexation of the property is allowed by State Code.

The applicant represents in the petition that the applicant owns 100% of the property for which the applicant seeks annexation, thus the petition complies with the signatory requirements under state law. State Code requires a survey of the proposed annexation area, which has been completed and is attached as the proposed plat amended.

While the property could be designated Resort Zone, the applicant has requested the subject property to be annexed be designated as RA-1-43.

Annexations fall under the category of legislative action. Therefore, the City Council has broad discretion regarding the petition. It can be approved or denied based on the discretion of the Council members. If the Council feels that the area will contribute to the community and will help promote the goals and policies of the General Plan, then the annexation should be considered. The City Council may consider any issue, included in the staff report or not, as a discussion item. Also, the City may require items from the petitioner that normally would not be allowed if a developer's property were already located and zoned in the City. In the past, petitioners of annexations have donated to the parks fund as part of their annexations. Since the action is legislative, the City Council is not bound to the same rules that an administrative process is bound to.

Per the City Code, the intent of the annexation code is the following:

It is the intent of this Chapter to ensure that property annexed to the City will contribute to the attractiveness of the community and will enhance the rural, resort image which is critical to the economic viability of the community, and that the potential fiscal effect of an annexation does not impose an unreasonable burden upon City resources and tax base.

This item has been noticed in the local newspaper for two weeks and on the State's website for the Planning Commission meeting. Public notices have been posted in three public locations in Midway advertising the meeting and agenda and notices will be mailed to all property owners within 600 feet of the proposed annexation for the public hearing that will held by the City Council.

ANALYSIS:

The comments italicized represent Planning Staff's comments pertaining to compliance or lack of compliance with the findings the Planning Commission, and ultimately the City Council, must make in considering this request. Section 9.05.020 requires specifically that Staff address the following issues:

- A. The ability to meet the general annexation requirements set forth in this Title; Planning staff believes that the proposal does comply with the general requirements of this Title.
- B. An accurate map of the proposed annexation area showing the boundaries and property ownership within the area, the topography of the area and major natural features, e.g. drainage, channels, streams, wooded areas, areas of high water table, very steep slopes, sensitive ridgeline areas, wildfire/wild land interface areas, and other environmentally sensitive lands: *The proposed annexation plat and concept plan have been submitted and are attached to this report. The proposed annexation plat depicts the boundaries. The applicant also provided a sensitive lands study, a copy of which is attached. Per the study by CMT Technical Services. "Investigations at the Subject Property indicate drainages, areas of high water table, and surface water features" as depicted on Appendix B to the report, but "no wetlands". Given the size of the proposed annexation, there should be sufficient non-sensitive land area for the use proposed (one (1) single family home).*
- C. Identification of current and potential population of the area and the current residential densities: *Currently there are no dwellings in the annexation area. The area directly south of the proposed annexation contains the Lodges at Snake Creek PUD, consisting of 62 units. The area directly west of the proposed annexation is vacant land, as is the property to the north. The area directly east of the proposed annexation area is Pine Canyon Road, which is bounded on the east by single family homes. The proposed use for the property to be annexed is construction of one (1) single family home.*
- D. Land uses presently existing and those proposed: *Currently the land in the area is undeveloped. There were no water shares associated with the property, therefore it was not used for agricultural purposes despite the lack of development. The proposed land use is one single family home.*
- E. Character and development of adjacent properties and neighborhoods: *The properties surrounding the proposed annexation are predominantly being used as follows: to the south, the Lodges at Snake Creek PUD consisting of 62 units; to the north, undeveloped; to the west, vacant land; and to the east, North Pine Canyon Road with single family homes along the east side of the road.*

- F. Present zoning and proposed zoning: *The current County zoning is RA-1, which is a one-acre residential zone. The planned zoning that Midway has established is RA-1-43.*
- G. A statement as to how the proposed area and/or its potential land use will contribute to the achievement of the goals and policies of the Midway City General Plan and the Midway City Vision: *The petitioner has indicated that the 3.5-acre parcel will be developed with one (1) single-family dwelling to be used by the petitioner as a home. This matches the vision described in the General Plan for low-density residential in the RA-1-43 zone.*
- H. Assessed valuation of properties within the annexation area: *The assessed value of the property has not been submitted.*
- I. Potential demands for various municipal services and the need for land use regulation in the area, e.g. consideration of the distance from the existing utility lines, special requirements for sensitive land review and fire protection in wildfire or wild land areas, location within hazardous soils area, and feasibility of snow removal from public streets: *If the property is annexed, the City will be required to provide additional services to the area. Office staff in the various City departments will spend time working on the development and with the residents in the annexed area. This includes land use applications, building permits, and utility payments. These services cost the City money, but the applicant advises this will be limited to one (1) single family residence rather than higher densities such as resort zone. The City does have water lines fronting the area of the proposed annexation and other utilities are located nearby. The subject property fronts North Pine Canyon Road so the City will not take on any more burden for road maintenance since Pine Canyon Road is already maintained by the City.*
- J. The effect the annexation will have upon City boundaries and whether the annexation will ultimately create potential for future islands, undesirable boundaries, and difficult service areas: *The annexation will increase the City's boundaries. The proposed annexation will not create an unincorporated island or peninsula as defined by State law. The annexation also will not produce any areas that are difficult to service.*
- K. A proposed timetable for extending municipal services to the area and recommendation on how the cost thereof will be paid: *City services are up to the boundary of the annexation, so the applicant will only have to connect to existing services and the City should incur no development cost.*
- L. Comparison of potential revenue from the annexed properties with the cost of providing services thereto: *The increase in tax revenue from a single-family home does not offset the cost to the City to provide services, however, this deficiency is less than it would be with the increased density that might be allowed under the Code.*

- M. An estimate of the tax consequences and other potential economic impacts to residents of the area to be annexed: *There are no existing dwellings in the proposed annexation area.*
- N. Recommendations or comments of other local government jurisdictions regarding the annexation proposal and the potential impact of the annexation on the general county economic needs, goals, or objectives: *No government jurisdiction or agency has objected to the proposed annexation*.
- O. Location and description of any historic or cultural resources: *None have been identified.*

Additional Items of consideration

- The City gains control over zoning once an area is annexed. This helps the City ensure that uses on the property will be in harmony with the General Plan.
- Trail connectivity should be considered with the petition. The Midway Master Trail Plan calls for completion of a pedestrian trail along Warm Springs Road and North Pine Canyon Road connecting to Cari Lane. The General Plan also calls for a bike lane along North Pine Canyon Road. The subject property includes portions of the contemplated walking and biking trails. Consideration of annexation should include discussion of dedication of road and property required for these purposes.
- The most recent applicants for annexation to Midway have contributed to the parks fund as well as trail funds and/or reimbursement. The average cost per acre annexed into Midway for the parks fund have paid \$589.11 per acre. If following the model of previous annexations, the required parks annexation donation fee is \$589.11 x 3.5 acres = \$2,061.89.
- The proposed plat shows frontage along Pine Canyon Road of 198.02'. The General Plan calls for an 8-foot trail along North Pine Canyon. The most recent applicants for annexation to Midway have paid the costs for the trail across their property. The City Engineer estimates an average cost of \$25 per linear foot. 198.02 feet x \$25 per linear foot = \$4,950.50 to be paid by the applicant prior to recording the annexation plat.
- Water The applicant appeared before the Water Board on April 1, 2024. Water Board calculations for the proposed annexation are as follows:
 - 3.5-acre parcel (152,460 sq. ft.)
 - 3.33-acre parcel (145,055 sq. ft.) after road dedication
 - Impervious area for dwellings, accessory structures, hard surfaces

- 0.18 acres (8,000 sq. ft.)
- Irrigated acreage
 - 0.81 acres (35,284 sq. ft.) x 3 = 2.44 acre feet
- 1 culinary connection for dwelling
- o 0.8 acre feet
- Total = 3.24 acre feet

Since no water rights were purchased by the applicant with the property, the applicant has had to locate and acquire the required water rights, which the applicant represents has been done.

All required water rights need to be dedicated to the City prior to the recording of a subdivision plat.

• Sewer – The applicant would have to connect into the municipal sewer line on Cari Lane and continue the line to the lot proposed for annexation at the developer's expense.

PLANNING COMMISSION RECOMMENDATION:

Motion: Commissioner Nokes: I make a motion that we recommend approval for the petitioning for annexation of the Old Trace Annexation which consists of 3.5 acres. The property is in the Midway Growth Boundary and located at 1221 North Pine Canyon Road. The proposed zoning for the property is RA-1-43 (residential-agricultural 1-acre). We also approve the staff findings and the eight conditions listed in the report. Seconded: Commissioner Wardle Commissioner Garland Any discussion on the motion? Commissioner Garland: All in favor. Ayes: Commissioners: Wardle, Osborne, Nokes, Miles, Facer, Knight Motion: Passed

POSSIBLE FINDINGS:

- The proposal is a legislative action.
- The proposed annexation does comply with the intent of the annexation code.
- The City will gain control over land use and zoning if the area is annexed.
- The proposal will increase density and traffic to the area, but the density of the project is relatively low at a single-family dwelling on 3.5 acres. This will help promote the vision of the general plan to preserve more open area and a rural atmosphere.

• Annexation would promote connectivity of trails and bike lanes set forth in the Midway City General Plan.

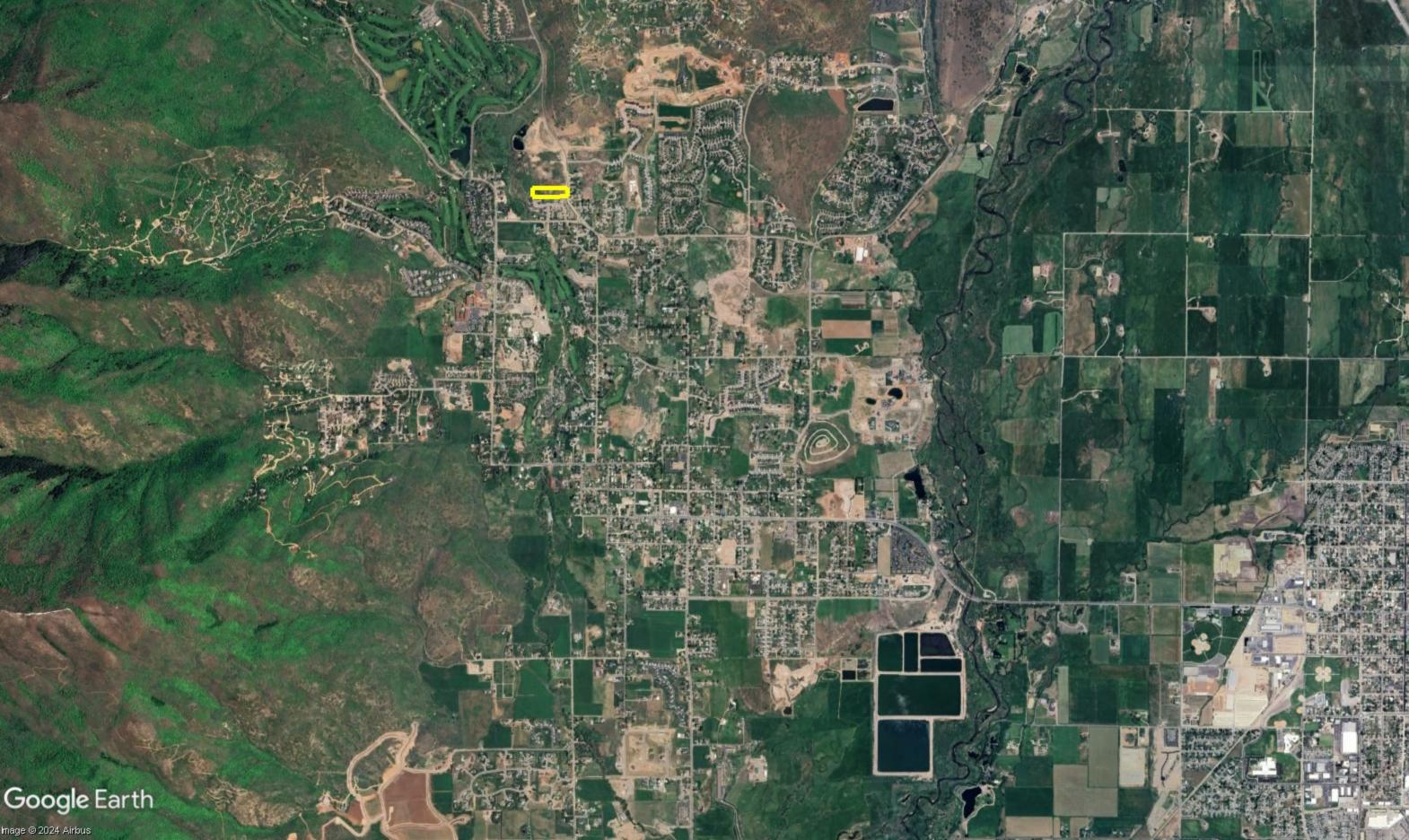
ALTERNATIVE ACTIONS:

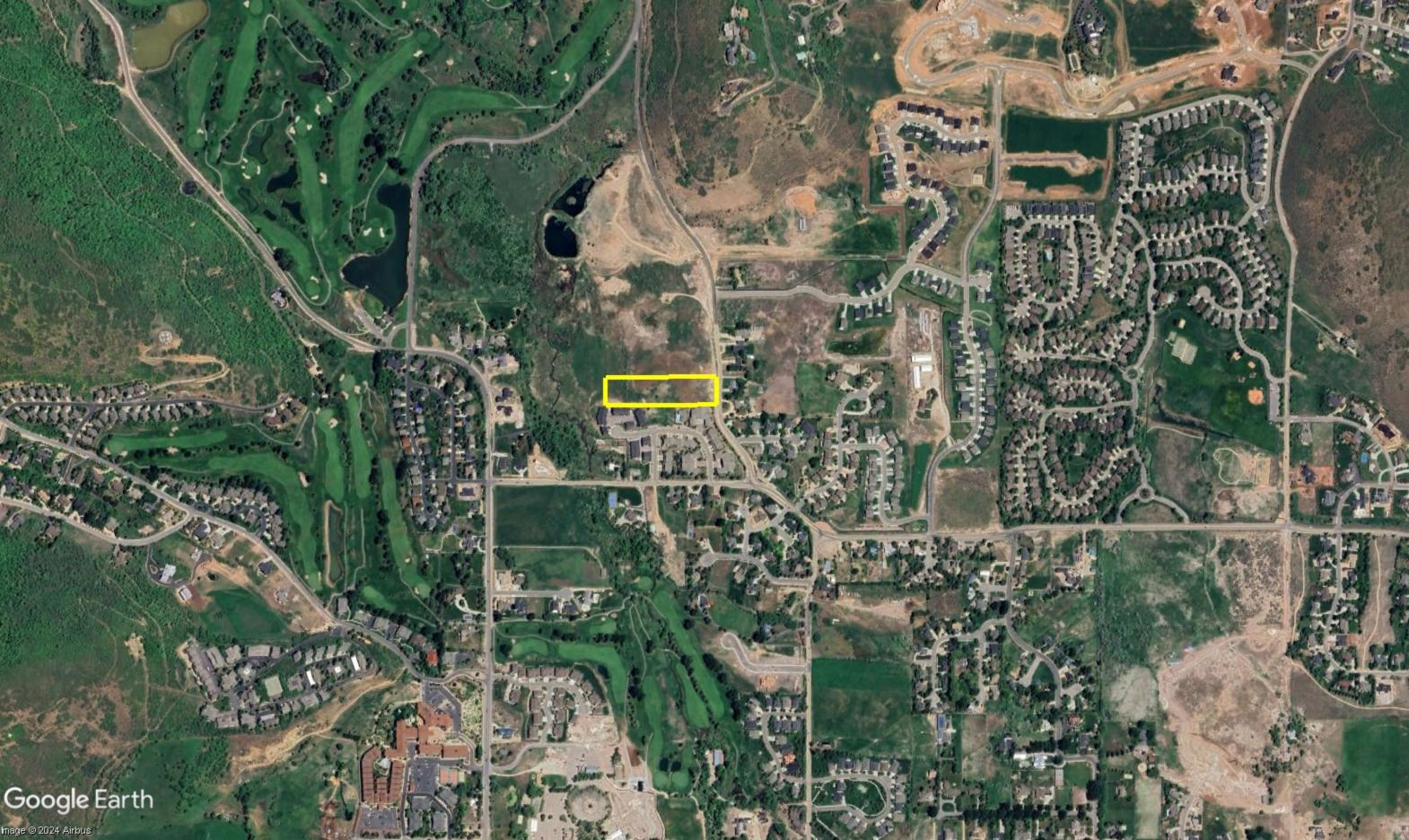
- 1. <u>Approval</u>. This action can be taken if the City Council finds that the annexation is in the best interest of the community.
 - a. Accept staff report
 - b. List accepted findings
 - c. Place condition(s)
- 2. <u>Continuance</u>. This action can be taken if the City Council finds there are unresolved issues.
 - a. Accept staff report
 - b. List accepted findings
 - c. Reasons for continuance
 - i. Unresolved issues that must be addressed
 - d. Date when the item will be heard again
- 3. <u>Denial</u>. This action can be taken if the City Council finds that the request is not in the best interest of the community.
 - a. Accept staff report
 - b. List accepted findings
 - c. Reasons for denial

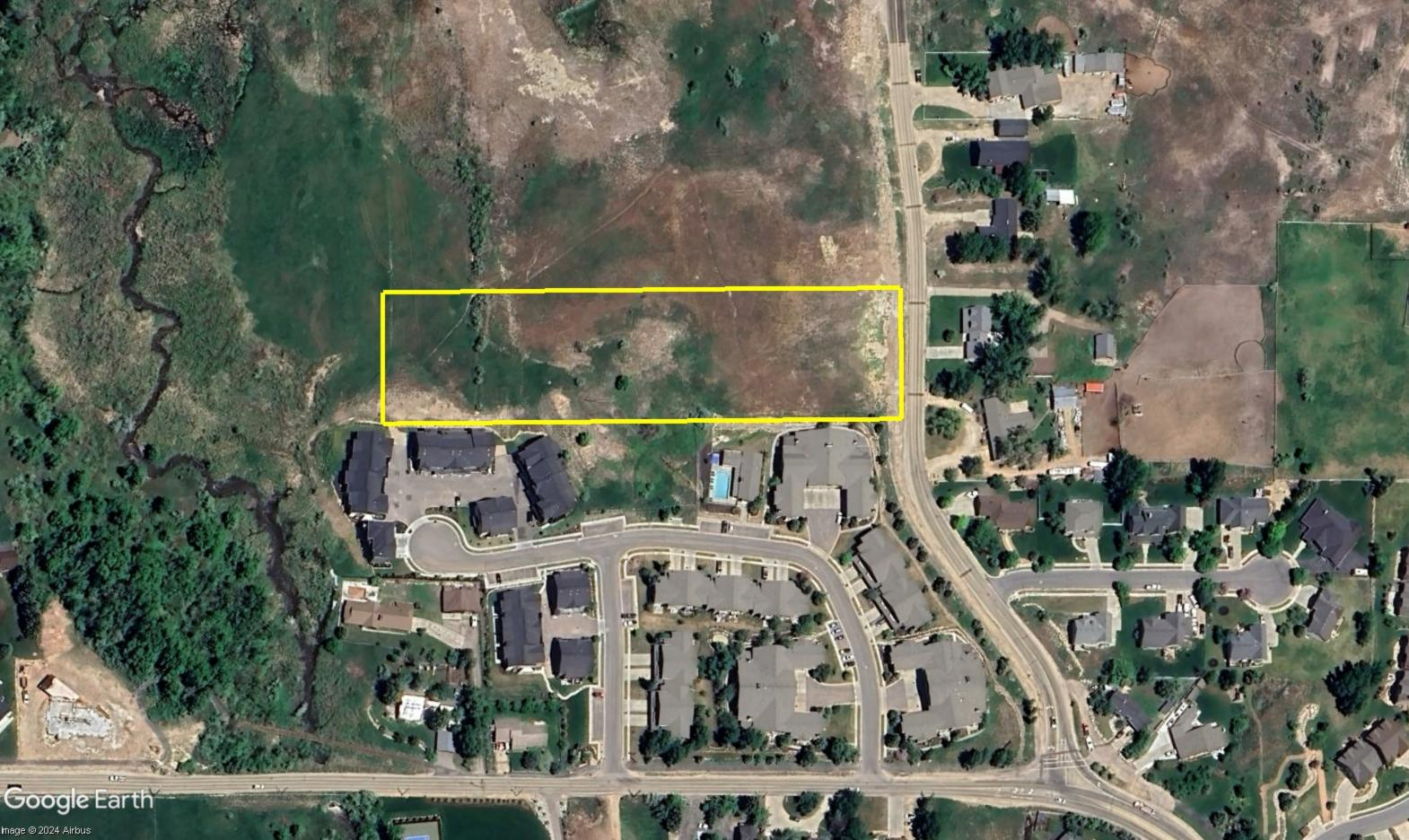
PROPOSED CONDITIONS:

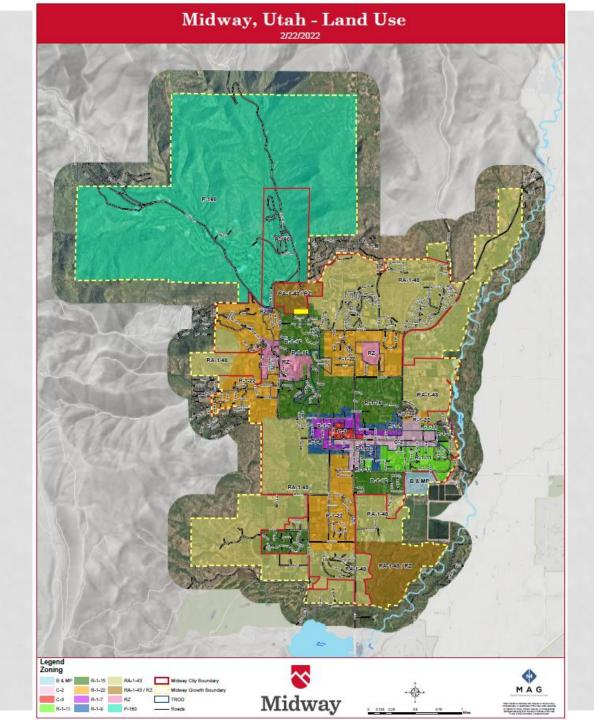
- 1. All required water rights will be dedicated to the City, before the subdivision plat is recorded, as recommended by the Midway Water Advisory Board
- 2. A deed restriction is recorded on the lot that in perpetuity restricts the lot from being further subdivided and a note is included on the subdivision plat that explains this limitation on the lot.
- 3. The owners shall dedicate the remaining portion of the right-of-way needed for Pine Canyon Road (which will include use as a bike lane). The owners will also dedicate a 20' public trail easement along the east side of the property. The dedications are required as part of the subdivision plat.

- 4. Funds to build the bike lane along Pine Canyon Road are added to the general trails fund. Those funds will be used as part of a larger improvement project that will complete the bike lane along the entirety of Pine Canyon Road.
- 5. Funds to build the pedestrian trail along Pine Canyon Road are added to the general trails fund. Those funds will be used as part of a larger improvement project that will complete the pedestrian trail along the entirety of Pine Canyon Road.
- 6. The driveway to the lot, which accesses Pine Canyon Road, shall have a turn around so that no vehicles will back into Pine Canyon Road.
- 7. A park donation fee of \$2,061.89 is required prior to recording of the annexation plat. A trail fee of \$4,950.50 to be paid by the applicant prior to recording the annexation plat.
- 8. The applicant shall comply with all Midway City, Midway Sanitation District, and Midway Irrigation Company Requirements for water and sewer.





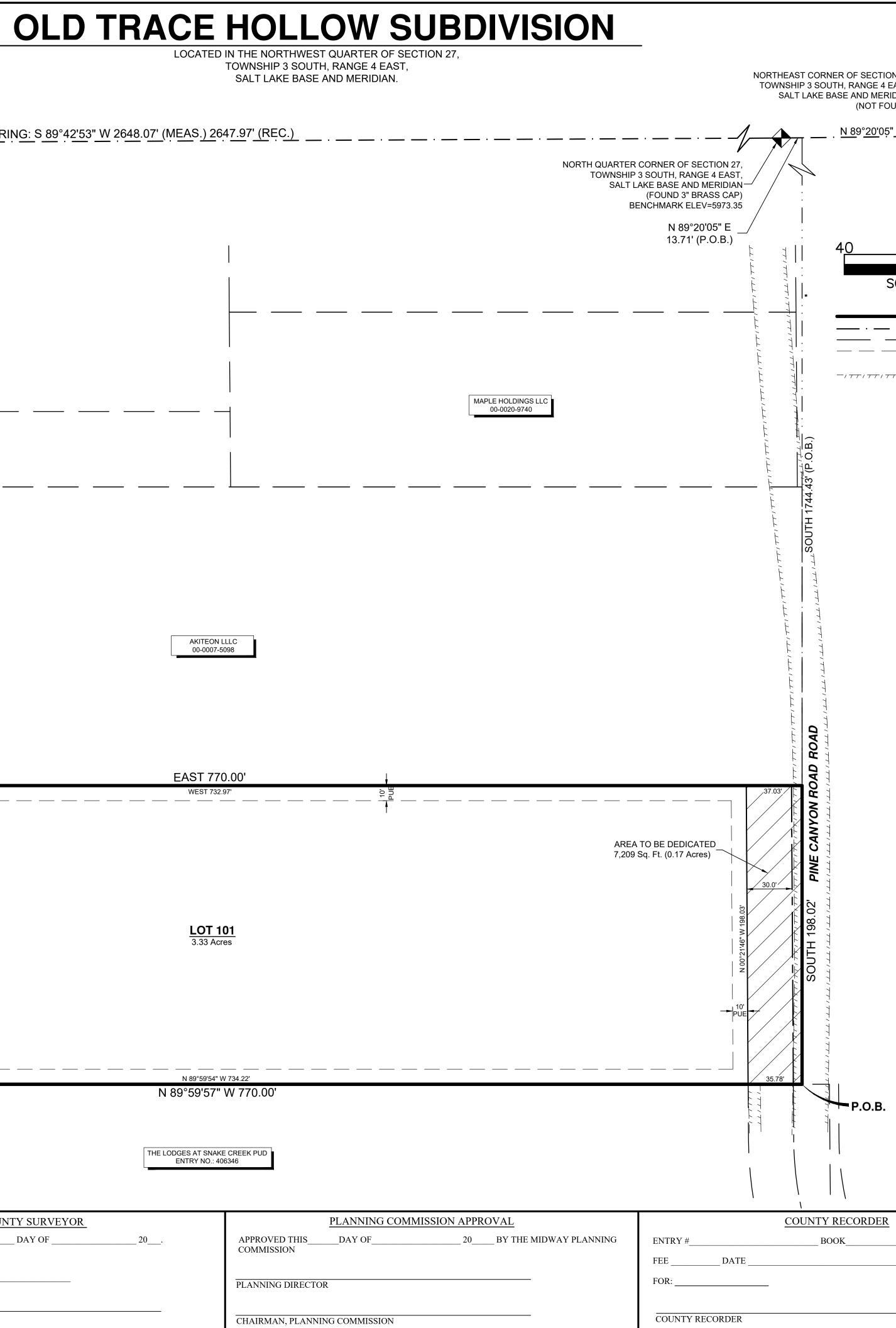


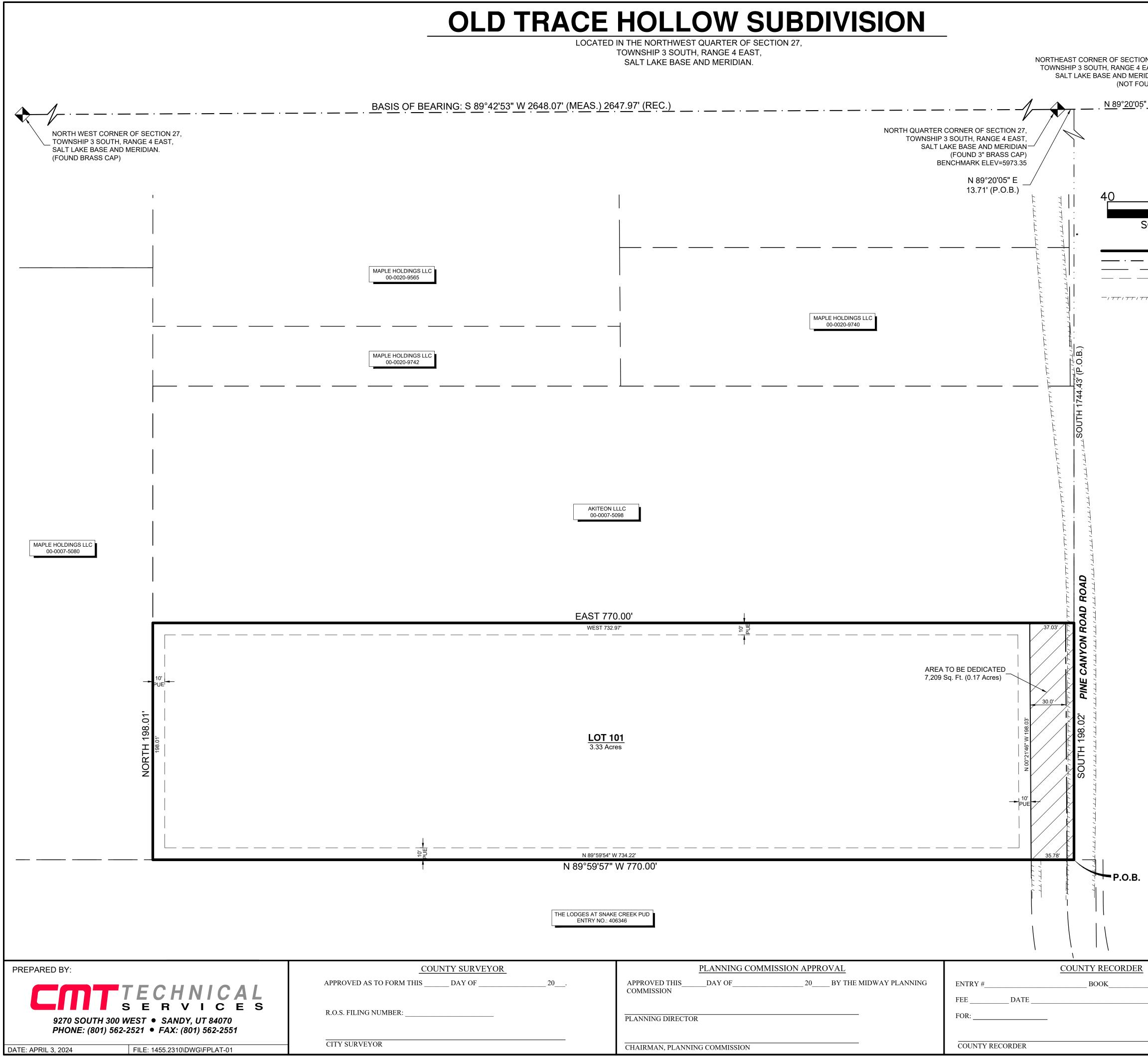




0	

OLD TRACE HOLLOW ANNEXATION LOCATED IN THE NORTHWEST QUARTER OF SECTION 27, TOWNSHIP 3 SOUTH, RANGE 4 EAST, SALT LAKE BASE AND MERIDIAN.				
NORTH WEST CORNER OF SE TOWNSHIP 3 SOUTH, RANGE SALT LAKE BASE AND MERIDIA (FOUND BRASS CAP)	EAST,	NORTH QUARTER CORNER OF SECTION 27, TOWNSHIP 3 SOUTH, RANGE 4 EAST, SALT LAKE BASE AND MERIDIAN (FOUND 3" BRASS CAP) BENCHMARK ELEV=5973.35 N 89°20'05" E 13.71' (P.O.B.)	TOWNSHIP 3 SOUTH, RANGE 4 EAST,	N A 40 0 40 80 SCALE IN FEET
	MAPLE HOLDINGS LLC 00-0020-9565	MAPLE HOLDINGS LLC 00-0020-9740	TH 174.43' (P.O.B.)	LEGEND PROPERTY TO BE ANNEXED CITY BOUNDARY LINE SECTION LINE ADJOINING PARCELS TTTTTTTTTTTTTTTTTTTTTTTTTTTTTTTTTTTT
	MAPLE HOLDINGS LLC 00-0020-9742			<u>SURVEYOR'S CERTIFICATE</u> I, MICHAEL S. WITHERS, DO HEREBY CERTIFY THAT I AM A PROFESSIONAL LAND SURVEYOR AND THAT I HOLD LICENSE NO. 7377758 AS PRESCRIBED UNDER THE LAWS OF THE STATE OF UTAH AND THAT THIS IS A TRUE AND ACCURATE MAP OF THE TRACT OF LAND TO BE ANNEXED TO MIDWAY CITY, WASATCH COUNTY, UTAH
MAPLE HOLDINGS LLC 00-0007-5080				MICHAEL S. WITHERS HICHAEL S. WITHERS H-3-24 MICHAEL S. HICHAEL S. HICHAE
	AKITEON LLLC 00-0007-5098			BASIS OF BEARING BASIS OF BEARING IS SOUTH 89°42'53" WEST BETWEEN THE NORTH QUARTER CORNER AND THE NORTHWEST CORNER OF SECTION 27, TOWNSHIP 3 SOUTH, RANGE 4 EAST, SALT LAKE BASE AND MERIDIAN, HAVING A MEASURED DISTANCE OF 2648.07 FEET AS SHOWN HEREON.
	EAST 770.00'			BOUNDARY DESCRIPTION BEGINNING AT A POINT ON THE NORTHERLY BOUNDARY LINE OF THE LODGES AT SNAKE CREEK ON FILE AND OF RECORD AT THE WASATCH COUNTY RECORDER'S OFFICE AS ENTRY NUMBER 406436; SAID POINT BEING NORTH 89°20'05" EAST, ALONG THE SECTION LINE, 13.71 FEET AND SOUTH, 1744.43 FEET FROM THE NORTH QUARTER CORNER OF SECTION 27, TOWNSHIP 3 SOUTH, RANGE 4 EAST, SALT LAKE BASE AND MERIDIAN; AND RUNNING THENCE NORTH 89°59'57" WEST, ALONG SAID NORTHERLY BOUNDARY LINE, 770.00 FEET; THENCE NORTH, 198.01 FEET; THENCE EAST, 770.00 FEET; THENCE SOUTH, 198.02 FEET TO THE POINT OF BEGINNING.
	PROPERTY TO BE ANNEXE 3.50 Acres	<u>D</u>		EXCEPTING ANY PORTION THEREOF LYING WITHIN PINE CANYON ROAD. CONTAINS: 3.50 ACRES
	N 89°59'57" W 770.00'			MAYOR DATE CITY ATTORNEY DATE RECORDER'S SEAL
	THE LODGES AT SNAKE CREEK PUD ENTRY NO.: 406346		P.O.B.	CITY ENGINEER DATE ATTEST:
	COUNTY SURVEYO APPROVED AS TO FORM THIS DAY OF R.O.S. FILING NUMBER: CITY SURVEYOR	DR COUNTY RECORDER 20 ENTRY #BOOKPAGE DATE:TIMEBOOKPAGE FOR: MIDWAY CITY COUNTY RECORDER MARCY M MURRAY	PREPARED BY: CONTRACTOR OF CONTRACTOR OF CONTACTOR OF CONTACTOR OF CONTACTOR OF CONTACTOR OF CONTACTOR OF CONTAC	OLD TRACE HOLLOW ANNEXATION PLATLOCATED IN THE NORTHWEST QUARTER OF SECTION 27, TOWNSHIP 3 SOUTH, RANGE 4 EAST, SALT LAKE BASE AND MERIDIAN.DATE: APRIL 3, 2024FILE: 1455.2310\DWG\ANNEX-PLATSHEET: 1 OF 1





	SURVEYOR'S CERTIFICATE
	I, MICHAEL S. WITHERS, A PROFESSIONAL LAND SURVEYOR, CERTIFY THAT I HOLD LICENSE NO. 7377758 IN ACCORDANCE WITH TITLE 58, CHAPTER 22, OF THE PROFESSIONAL ENGINEERS AND PROFESSIONAL LAND SURVEYORS LICENSING ACT. THAT AN ACCURATE SURVEY OF THE PROPERTY DESCRIPED HEREON HAS DEEN
	SURVEYORS LICENSING ACT, THAT AN ACCURATE SURVEY OF THE PROPERTY DESCRIBED HEREON HAS BEEN COMPLETED, IN ACCORDANCE WITH UTAH CODE SECTION 17-23-17, AND THAT I HAVE VERIFIED ALL MEASUREMENTS. I CERTIFY THAT BY THE AUTHORITY OF THE OWNERS, I HAVE PLACED MONUMENTS ON THE
N 27,	GROUND, AS REPRESENTED ON THIS PLAT, AND THAT THE PROPERTY SHOWN ON THIS PLAT AND DESCRIBED HEREWITH SHALL BE SUBDIVIDED INTO A LOTS HEREAFTER TO BE KNOWN AS OLD TRACE HOLLOW.
EAST,	TIERE WITH SHALL BE SUBDIVIDED INTO A LOTS TIEREAFTER TO BE KNOWN AS OLD TRACE HOLLOW.
	ANY SUL
	137718 1200 - 03-2024
	MICHAEL S. WITHERS, P.L.S. MICHAEL S. WITHERS
	4-3-24
	A PLE OF OF COR
<u>0 40 8</u> 0	BOUNDARY DESCRIPTION BEGINNING AT A POINT ON THE NORTHERLY BOUNDARY LINE OF THE LODGES AT SNAKE CREEK ON FILE AND
	OF RECORD AT THE WASATCH COUNTY RECORDER'S OFFICE AS ENTRY NUMBER 406436; SAID POINT BEING NORTH 89°20'05" EAST, ALONG THE SECTION LINE, 13.71 FEET AND SOUTH, 1744.43 FEET FROM THE NORTH
SCALE IN FEET	QUARTER CORNER OF SECTION 27, TOWNSHIP 3 SOUTH, RANGE 4 EAST, SALT LAKE BASE AND MERIDIAN; AND RUNNING THENCE NORTH 89°59'57" WEST, ALONG SAID NORTHERLY BOUNDARY LINE, 770.00 FEET; THENCE
LEGEND	NORTH, 198.01 FEET; THENCE EAST, 770.00 FEET; THENCE SOUTH, 198.02 FEET TO THE POINT OF BEGINNING.
PROPERTY LINE SECTION LINE	EXCEPTING ANY PORTION THEREOF LYING WITHIN PINE CANYON ROAD.
ADJOINING PARCELS	CONTAINS: 3.50 ACRES (1 LOT)
 PUBLIC UTILITY EASEMENT (PUE) 	
TITT EXISTING EDGE OF ASPHALT	BASIS OF BEARING
	BASIS OF BEARING IS SOUTH 89°42'53" WEST BETWEEN THE NORTH QUARTER CORNER AND THE NORTHWEST
	CORNER OF SECTION 27, TOWNSHIP 3 SOUTH, RANGE 4 EAST, SALT LAKE BASE AND MERIDIAN, HAVING A MEASURED DISTANCE OF 2648.07 FEET AS SHOWN HEREON.
	ONWER'S DEDICATION KNOW ALL MEN BY THESE PRESENTS THAT THE UNDERSIGNED OWNER(S) OF THE PROPERTY DESCRIBED
	HEREON, HAVE CAUSED THE SAME TO BE SUBDIVIDED INTO LOTS, PUBLIC STREETS, AND EASEMENTS, AND IN ACCORDANCE WITH THE TERMS AND CONDITIONS OF THE DECLARATION HEREBY DEDICATE THOSE AREAS
	LABELED AS PUBLIC STREETS AND EASEMENTS FOR THE CONSTRUCTION AND MAINTENANCE OF PUBLIC UTILITIES AND EMERGENCY VEHICLE ACCESS.
	UTILITIES AND EMERGENCT VEHICLE ACCESS.
	DATED THIS DAY OF, 2024.
	AKITEON LLC - MICHAEL CAHILL
	ACKNOWLEDGMENT
	STATE OF UTAH COUNTY OF S.S.
	j
	ON THISDAY OF, 2024, PERSONALLY APPEARED BEFORE ME, THE UNDERSIGNED NOTARY, MICHAEL CAHILL, OWNER OF AKITEON LLC, WHO DULY ACKNOWLEDGED TO ME THAT HE SIGNED
	IT FREELY AND VOLUNTARILY AND FOR THE PURPOSE THEREIN MENTIONED.
	NOTARY PUBLIC:
	MY COMMISSION EXPIRES:
	ACCEPTANCE BY LEGISLATIVE BODY
	THE CITY COUNCIL OF MIDWAY CITY, WASATCH COUNTY, UTAH, APPROVES THIS SUBDIVISION SUBJECT TO THE
	CONDITIONS AND RESTRICTIONS STATED HEREON, AND HEREBY ACCEPTS THE DEDICATION OF ALL STREET.
	CONDITIONS AND RESTRICTIONS STATED HEREON, AND HEREBY ACCEPTS THE DEDICATION OF ALL STREET, EASEMENTS, AND OTHER PARCELS OF LAND INTENDED FOR PUBLIC PURPOSES FOR THE PERPETUAL USE OF THE PUBLIC.
	EASEMENTS, AND OTHER PARCELS OF LAND INTENDED FOR PUBLIC PURPOSES FOR THE PERPETUAL USE OF THE PUBLIC.
	EASEMENTS, AND OTHER PARCELS OF LAND INTENDED FOR PUBLIC PURPOSES FOR THE PERPETUAL USE OF
	EASEMENTS, AND OTHER PARCELS OF LAND INTENDED FOR PUBLIC PURPOSES FOR THE PERPETUAL USE OF THE PUBLIC.
	EASEMENTS, AND OTHER PARCELS OF LAND INTENDED FOR PUBLIC PURPOSES FOR THE PERPETUAL USE OF THE PUBLIC. DATED THISDAY OF, A.D. 20
	EASEMENTS, AND OTHER PARCELS OF LAND INTENDED FOR PUBLIC PURPOSES FOR THE PERPETUAL USE OF THE PUBLIC.
	EASEMENTS, AND OTHER PARCELS OF LAND INTENDED FOR PUBLIC PURPOSES FOR THE PERPETUAL USE OF THE PUBLIC. DATED THIS DAY OF, A.D. 20 APPROVED ATTEST
	EASEMENTS, AND OTHER PARCELS OF LAND INTENDED FOR PUBLIC PURPOSES FOR THE PERPETUAL USE OF THE PUBLIC. DATED THISDAY OF, A.D. 20
	EASEMENTS, AND OTHER PARCELS OF LAND INTENDED FOR PUBLIC PURPOSES FOR THE PERPETUAL USE OF THE PUBLIC. DATED THIS DAY OF, A.D. 20 APPROVED ATTEST ATTEST CLERK - RECORDER (SEE SEAL BELOW)
	EASEMENTS, AND OTHER PARCELS OF LAND INTENDED FOR PUBLIC PURPOSES FOR THE PERPETUAL USE OF THE PUBLIC. DATED THIS DAY OF, A.D. 20 APPROVED ATTEST ATTEST CLERK - RECORDER (SEE SEAL BELOW)
	EASEMENTS, AND OTHER PARCELS OF LAND INTENDED FOR PUBLIC PURPOSES FOR THE PERPETUAL USE OF THE PUBLIC. DATED THISDAY OF, A.D. 20 APPROVED MAYOR ATTEST CLERK - RECORDER (SEE SEAL BELOW) APPROVED ATTEST CITY ATTORNEY
	EASEMENTS, AND OTHER PARCELS OF LAND INTENDED FOR PUBLIC PURPOSES FOR THE PERPETUAL USE OF THE PUBLIC. DATED THISDAY OF, A.D. 20 APPROVED ATTEST CLERK - RECORDER (SEE SEAL BELOW) APPROVED ATTEST CITY ATTORNEY CITY ATTORNEY CITY ATTORNEY CITY ENGINEER (SEE SEAL BELOW)
	EASEMENTS, AND OTHER PARCELS OF LAND INTENDED FOR PUBLIC PURPOSES FOR THE PERPETUAL USE OF THE PUBLIC. DATED THISDAY OF, A.D. 20 APPROVED MAYOR ATTEST CLERK - RECORDER (SEE SEAL BELOW) APPROVED ATTEST CITY ATTORNEY
	EASEMENTS, AND OTHER PARCELS OF LAND INTENDED FOR PUBLIC PURPOSES FOR THE PERPETUAL USE OF THE PUBLIC. DATED THISDAY OF, A.D. 20 APPROVED ATTEST CLERK - RECORDER (SEE SEAL BELOW) APPROVED ATTEST CITY ENGINEER (SEE SEAL BELOW) OLD TRACE HOLLOW SUBDIVISION LOCATED IN THE NORTHWEST QUARTER OF SECTION 27,
	EASEMENTS, AND OTHER PARCELS OF LAND INTENDED FOR PUBLIC PURPOSES FOR THE PERPETUAL USE OF THE PUBLIC. DATED THISDAY OF, A.D. 20 APPROVED ATTESTCLERK - RECORDER (SEE SEAL BELOW) APPROVED ATTESTCITY ENGINEER (SEE SEAL BELOW) OLD TRACE HOLLOW SUBDIVISION
	EASEMENTS, AND OTHER PARCELS OF LAND INTENDED FOR PUBLIC PURPOSES FOR THE PERPETUAL USE OF THE PUBLIC. DATED THISDAY OF, A.D. 20 APPROVEDMAYORATTESTCLERK - RECORDER (SEE SEAL BELOW) APPROVEDATTESTCITY ENGINEER (SEE SEAL BELOW) OLD TRACE HOLLOW SUBDIVISION LOCATED IN THE NORTHWEST QUARTER OF SECTION 27, TOWNSHIP 3 SOUTH, RANGE 4 EAST,
	EASEMENTS, AND OTHER PARCELS OF LAND INTENDED FOR PUBLIC PURPOSES FOR THE PERPETUAL USE OF THE PUBLIC. DATED THISDAY OF, A.D. 20 APPROVEDMAYORATTESTCLERK - RECORDER (SEE SEAL BELOW) APPROVEDATTESTCITY ENGINEER (SEE SEAL BELOW) OLD TRACE HOLLOW SUBDIVISION LOCATED IN THE NORTHWEST QUARTER OF SECTION 27, TOWNSHIP 3 SOUTH, RANGE 4 EAST,
PAGE	EASEMENTS, AND OTHER PARCELS OF LAND INTENDED FOR PUBLIC PURPOSES FOR THE PERPETUAL USE OF THE PUBLIC. DATED THISDAY OF, A.D. 20APPROVEDAAYORATTESTCLERK - RECORDER (SEE SEAL BELOW) APPROVED ATTESTCITY ENGINEER (SEE SEAL BELOW) OLD TRACE HOLLOW SUBDIVISION LOCATED IN THE NORTHWEST QUARTER OF SECTION 27, TOWNSHIP 3 SOUTH, RANGE 4 EAST, SALT LAKE BASE AND MERIDIAN.
PAGE	EASEMENTS, AND OTHER PARCELS OF LAND INTENDED FOR PUBLIC PURPOSES FOR THE PERPETUAL USE OF THE PUBLIC. DATED THISDAY OF, A.D. 20 APPROVEDMAYORATTESTCLERK - RECORDER (SEE SEAL BELOW) APPROVED ATTESTCTTY ENGINEER (SEE SEAL BELOW) OLD TRACE HOLLOW SUBDIVISION LOCATED IN THE NORTHWEST QUARTER OF SECTION 27, TOWNSHIP 3 SOUTH, RANGE 4 EAST, SALT LAKE BASE AND MERIDIAN.
	EASEMENTS, AND OTHER PARCELS OF LAND INTENDED FOR PUBLIC PURPOSES FOR THE PERPETUAL USE OF THE PUBLIC. DATED THISDAY OF, A.D. 20 APPROVEDATTESTCLERK - RECORDER (SEE SEAL BELOW) APPROVEDATTESTCITY ENGINEER (SEE SEAL BELOW) OLD TRACE HOLLOW SUBDIVISION LOCATED IN THE NORTHWEST QUARTER OF SECTION 27, TOWNSHIP 3 SOUTH, RANGE 4 EAST, SALT LAKE BASE AND MERIDIAN.
	EASEMENTS, AND OTHER PARCELS OF LAND INTENDED FOR PUBLIC PURPOSES FOR THE PERPETUAL USE OF THE PUBLIC. DATED THISDAY OF, A.D. 20 APPROVEDATTESTCLERK - RECORDER (SEE SEAL BELOW) APPROVEDATTESTCITY ENGINEER (SEE SEAL BELOW) OLD TRACE HOLLOW SUBDIVISION LOCATED IN THE NORTHWEST QUARTER OF SECTION 27, TOWNSHIP 3 SOUTH, RANGE 4 EAST, SALT LAKE BASE AND MERIDIAN.

CMTTECHNICAL S E R V I C E S



SENSITIVE LANDS ANALYSIS

PLN-ANX-8763 Annexation

About 1231 North Pine Canyon Road Midway, Wasatch County, Utah **CMT Project No. 1455.2310**

FOR: Jared Hutchings 1621 East Maple Avenue Salt Lake City, UT 84106

January 8, 2024

ENGINEERING • GEOTECHNICAL • GEOLOGY • ENVIRONMENTAL (ESA I & II) • MATERIALS TESTING • SPECIAL INSPECTIONS • ORGANIC CHEMISTRY • SURVEYING • PAVEMENT DESIGN •

EXECUTIVE SUMMARY

CMT Technical Services (CMT) has completed a Sensitive Lands Analysis for the Subject Property approximately 1231 North Pine Canyon Road, Midway, Wasatch County, Utah. The Subject Property consists of a single parcel with the following Wasatch County Parcel ID Number: 00-0007-5098.

The Subject Property is a rectangular, 7-acre, vacant lot on the west side of Pine Canyon Road. The lot slopes downward, mostly north to south. Vegetation on the Subject Property consists of grasses, forbs, shrubs, and trees.

A Sensitive Lands Analysis for the Subject Property was performed as part of the Midway City Annexation Approval Checklist. The analysis indicates drainages, areas of high water table, and surface water features are present on the Subject Property. These features were identified and surveyed in the field and then mapped. Results of the site investigation are detailed below and mapping data are included in **Sheet 1** and in a Digital Data Deliverable included in **Appendix B**.



Sensitive Lands Analysis

CMT Project 1455.2310: PLN-ANX-8763 Annexation

Table of Contents

1.0-INTRODUCTION	1
2.0-OBJECTIVES	2
2.1 Scope of Work	. 2
2.2 Limitations of Assessment	2
2.3 Deliverables	3
3.0-SITE DESCRIPTION	3
3.1 Location	3
3.2 Current Property Description	4
3.3 Property Information	4
3.4 Neighboring Properties	4
4.0-SITE RECONNAISSANCE	4
4.1 Methodology	4
4.2 Observations	5
4.2.1 Topography	. 5
4.2.2 Drainages	5
4.2.3 Channels	5
4.2.4 Streams	. 5
4.2.5 Wooded Areas	. 5
4.2.6 Areas of High Water Table	5
4.2.7 Surface Water	6
5.0-FINDINGS and CONCLUSIONS	6
6.0-CLOSURE	6
7.0-REFERENCES	7

FIGURES

APPENDICES

Figure 1: Vicinity Map Figure 2: Site Map

Appendix A: Appendix B: Appendix C:

Sensitive Lands Analysis Form / Site Photographs Sheet 1 and Digital Data Deliverable Supporting Documentation



1.0-INTRODUCTION

CMT Technical Services (CMT) was retained by Jared Hutchings to conduct a Sensitive Lands Analysis for the subject site located at approximately 1231 North Pine Canyon Road, Midway, Wasatch County, Utah. The site will be referred to herein as the Subject Property.

The purpose of the Sensitive Lands Analysis is to meet the annexation requirements as specified in the Midway City Municipal Code Sections 9.05.020(B) and 16.14.030(B & D). Specifically:

9.05.020(B): An accurate map of the proposed annexation area showing the boundaries and property ownership within the area, the topography of the area and major natural features, e.g. drainage, channels, streams, wooded areas, areas of high water table, very steep slopes, sensitive ridge line areas, wildfire/wild land interface areas, and other environmentally sensitive lands.

16.14.030(B): Scope. Though, not every one of the seven sections shall be fully applicable to all areas of the City, the intent is to ensure that a review of all seven sections of the Chapter is performed for all applications. Though not all may be found applicable, all must be reviewed. The Sensitive Lands Chapter will be applied to those areas throughout the corporate limits of Midway City that fit within the definitions of sensitive areas contained in this section, or as mapped and adopted by Midway City or other regulatory bodies having jurisdiction. Any development project or structure proposed or other land use which could affect the sensitive lands within the City shall be reviewed by City staff for compliance with this section at the initial stage of the application process. City staff shall have the authority to direct the applicant to prepare the needed documents and/or studies to show compliance with this Chapter before the appropriate approving person or body.

16.14.030(D): Annexations. Annexation petitioners must conduct a sensitive lands analysis of the full area being considered for annexation. Any findings of sensitive lands will be updated into the City maps and inventories herein described. This initial annexation inventory notwithstanding, future development applications within the annexation must also submit to a future sensitive lands analysis at the time of application for development.



The Subject Property is found at Latitude: 40.531997° N and Longitude: -111.483202° W. The location of the Subject Property is shown on **Figure 1**, below.



FIGURE 1. VICINITY MAP

2.0-OBJECTIVES

2.1 Scope of Work

The purpose of the Sensitive Lands Analysis is to identify environmentally sensitive features within the proposed annexation area. Per the Midway City Municipal Code, these features include drainages, channels, streams, wooded areas, areas of high water table, steep slopes, ridge line areas, and wildfire/wild land interface area. Work performed to complete this analysis included a field investigation by an environmental professional to identify those environmentally sensitive features at the Subject Property, followed by a survey crew to map the identified features.

2.2 Limitations of Assessment

CMT has performed this assessment with the usual care and thoroughness of a consulting professional based on the scope-of-work, limits of time, cost, and publicly available, reasonably ascertainable, and practically reviewable information. We have made no attempt to determine the marketability of the Subject Property or its suitability for any particular use, and such a determination should not be inferred based solely on this report.

CMT TECHNICAL SERVICES

2.3 Deliverables

This Sensitive Lands Analysis Report will include the environmental professional's field notes of observations of the Subject Property and an accompanying photo log in **Appendix A**. An electronic attachment to this report, included in **Appendix B**, will include all digital survey information, including property boundaries, topography, and any environmentally sensitive features identified in the analysis.

3.0-SITE DESCRIPTION

3.1 Location

The Subject Property is located at approximately 1231 North Pine Canyon Road, Midway, Wasatch County, Utah. The location of the Subject Property is shown on **Figure 1**. The Subject Property consists of a single parcel with the following Wasatch County Parcel ID Number: 00-0007-5098. The approximate boundaries of the entire Subject Property are shown in red on **Figure 2** below.



FIGURE 2. SITE MAP

3.2 Current Property Description

The Subject Property is a rectangular, 7-acre lot on the west side of Pine Canyon Road. The lot slopes downward, mostly north to south. Vegetation on the Subject Property consists of grasses, forbs, shrubs, and trees. Several photographs of the Subject Property and adjacent areas are included in **Appendix A**.

3.3 Property Information

The Subject Property is comprised of a single parcel. The parcel information for the subject parcel was identified on the Wasatch County parcel assessor's website:

PARCEL NO	ADDRESS	ACRES	OWNER
00-0007-5098	NA	7.00	AKITEON, LLC

The listed property boundary description is as follows:

BEG 897.9 FT N OF SE COR NW1/4 SEC 27, T3S, R4E, SLM; W.770FT; N.396FT; E.770FT;S.396FT TO BEG AREA: 7 ACRES

3.4 Neighboring Properties

The current uses of the surrounding, adjacent properties are as follows:

- North: Parcels 00-0020-9742 and 00-0020-9740, owned by Maple Holdings LLC and Chuck Elliot, vacant parcels
- East: Pine Canyon Road, then Parcel 00-0013-5744, owned by Paul Taylor, a single-family residence; Parcel 00-0020-0477, owned by Joann Huber, TR and Mary Collen Huber Fugate, a single family residence; Parcel 00-0020-0479, owned by Ronald G Davies, TR and Jan I Davies, TR, a single-family residence; and Parcel 00-0020-0478, owned by Carol Bonner and Kristine Kutschkau (JT), a single-family residence.
- South: The Lodges at Snake Creek, PUD. A Plat Map for these parcels is included in Appendix C.

West: Parcel 00-0007-5080, owned by Maple Holdings LLC and Chuck Elliot, vacant parcel

4.0-SITE RECONNAISSANCE

4.1 Methodology

A reconnaissance of the Subject Property and adjacent, surrounding properties was conducted on December 14, 2023. The weather conditions at the time of the reconnaissance were sunny with a temperature of approximately 40 degrees Fahrenheit. The purpose of the reconnaissance was to visually observe the Subject Property and to identify environmentally sensitive features present on the Subject Property. A summary of the



observed conditions on the Subject Property was documented in a Sensitive Lands Analysis Form, included in **Appendix A**.

4.2 Observations

4.2.1 Topography

The Subject Property is a mostly-level parcel that slopes gently downward to the south and southwest. All mapped features are shown in **Sheet 1** included in **Appendix B**. A topography map is included in the electronic deliverables in **Appendix B**.

4.2.2 Drainages

Three shallow drainage ditches were observed on the Subject Property. Two shallow, less than 12 inches deep, drainages were observed running south-southeast and southwest from the north border of the Subject Property, and a third drainage, approximately 12 to 18 inches deep, was observed running mostly north to south on the western half of the Subject Property. The drainages were dry at the time of the site observation. A map including the drainages is included in the electronic data in **Appendix B**.

4.2.3 Channels

No channels were observed on the Subject Property.

4.2.4 Streams

No streams were observed on the Subject Property.

4.2.5 Wooded Areas

No wooded areas were observed on the Subject Property.

4.2.6 Areas of High Water Table

Two areas of high water table were observed on the Subject Property. The first is a roughly triangle-shaped area pointing south from the north property boundary on the west side of the Subject Property. This area was characterized by thickets of willows (*Salix* sp.) adjacent to the drainage. The second area is an irregular shaped area at the south side of the Subject Property characterized by tall herbaceous vegetation.

A review of the US Fish and Wildlife Service National Wetlands Inventory indicates no wetlands have been mapped on the Subject Property. A Freshwater Forested/Shrub Wetland associated with Snake Creek is mapped to the west of the Subject Property.

CMT TECHNICAL S E R V I C E S

Maps of the areas of high water table are included in the electronic data in **Appendix B**.

4.2.7 Surface Water

A pump on a property adjacent to the south of the Subject Property is discharging water at the south boundary, creating an area of standing water. The presence of standing water in this location is likely due to the ongoing pump discharge, not a natural water way. The pump discharge would need to be relocated to determine the actual status of the surface water at the site.

A map of the surface water is included in the electronic data in **Appendix B**.

5.0-FINDINGS and CONCLUSIONS

Investigations at the Subject Property indicate drainages, areas of high water table, and surface water features. These areas have been surveyed and mapped. All survey data are included with this report in a digital data format in **Appendix B**.

6.0-CLOSURE

We appreciate the opportunity to be of service to you on this project. If you have any questions, please call.

CMT Technical Services

roptal E Walker

Krystal Walker Environmental Engineer Rob Law, PLS Survey Division Manager



7.0-REFERENCES

Wasatch County Recorder Parcel Information Map:

https://wasatch.maps.arcgis.com/apps/webappviewer/index.html?id=02c20118f66f40b98662c4356c741e6e

National Wetlands Inventory: <u>https://fwsprimary.wim.usgs.gov/wetlands/apps/wetlands-mapper/</u>

CMTTECHNICAL S E R V I C E S



SENSITIVE LANDS ANALYSIS FORM SITE PHOTOGRAPHS



SENSITIVE LANDS ANALYSIS FORM

Project Name: PLN-ANX-8763 Annexation			
CMT Project No.	1455.2310		
Project Address:	Approximately 1231 North Pine Canyon Road, Midway, UT		
Date of Site Reconnaissance:	December 14, 2023		
Weather Conditions	Sunny, 40° F		

FEATURE	MAP LOCATION	PHOTOS	DIMENSIONS	OTHER DETAILS
Ownership	х	х	See property boundary description in report.	
Topography	X	Х	NA	
Drainage Channels	х	Х	NA	
Streams	NA	NA		
Wooded Areas	NA	NA		
Areas of High Water Table	х	х	See Sheet 1	Nearest wetland is mapped to the southwest of the property, per the National Wetlands Inventory
Very Steep Slopes	NA	NA		
Sensitive Ridgeline Areas	NA	NA		
Wildfire/Wild Land Interface Areas	NA	NA		
Other Environmentally Sensitive Lands	х	Х	See Sheet 1	Surface water feature at south side of property.

CTTTECHNICAL s e r v i c e s

Photograph 1 Sensitive Lands Analysis Date: 12/14/2023 Image: Analysis Direction Photo Taken: Image: Analysis NW Image: Analysis Description: Image: Analysis View of the Subject Properly from the southeast corner. Image: Analysis

Photograph 2

Date: 12/14/2023

Direction Photo Taken:

SW

Description:

View of the standing water at the south boundary of the Subject Property. Note the hose running through the middle of the water.



Photograph 3 Sensitive Lands Analysis Photograph 3 Date: 12/14/2023 Direction Photo Taken: W W Description: View of the willow thicket at the area of high water table on the north side of the Subject Property. For the subject Property.

Photograph 4

Date: 12/14/2023

Direction Photo Taken:

NNW

Description:

View of the drainage channel on the west half of the Subject Property.



Photograph 5 Sensitive Lands Analysis Date: 12/14/2023 Image: Company State Direction Photo Taken: Image: Company State

SW

Description:

Area of high water table at the south boundary of the Subject Property. Note the taller vegetation adjacent to the shorter vegetation.



Photograph 6

Date: 12/14/2023

Direction Photo Taken:

Description:

View of the shallow drainage running mostly north/south through the middle of the Subject Property.

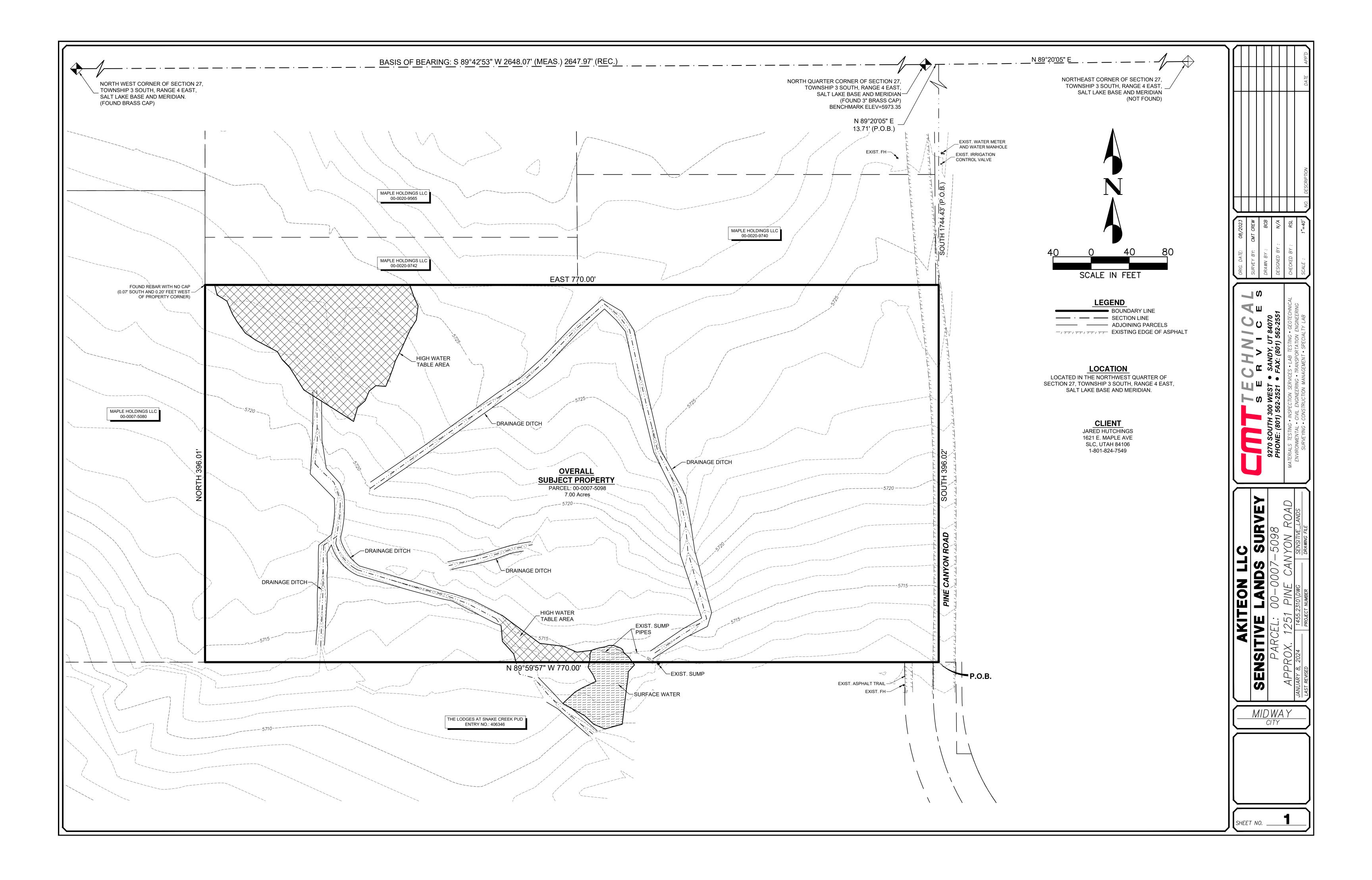


СПТ РНОТО LOG			
	PLN-ANX-8763	Sensitive Lands Analysis	
Photograph 7			
Date: 12/14/2023			
Direction Photo Taken:			
SW			
Description: View of the shallow drainage running mostly northeast/southwest from the north boundary of the Subject Property.			



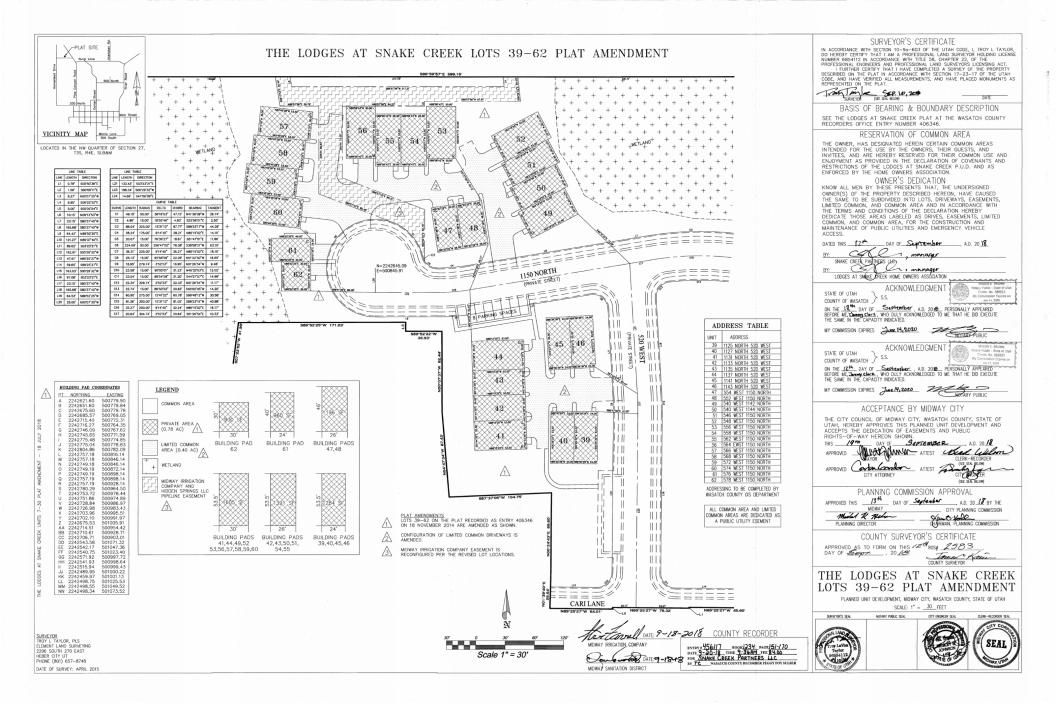
SHEET 1 DIGITAL DATA DELIVERABLE SUBMITTED ELECTRONICALLY

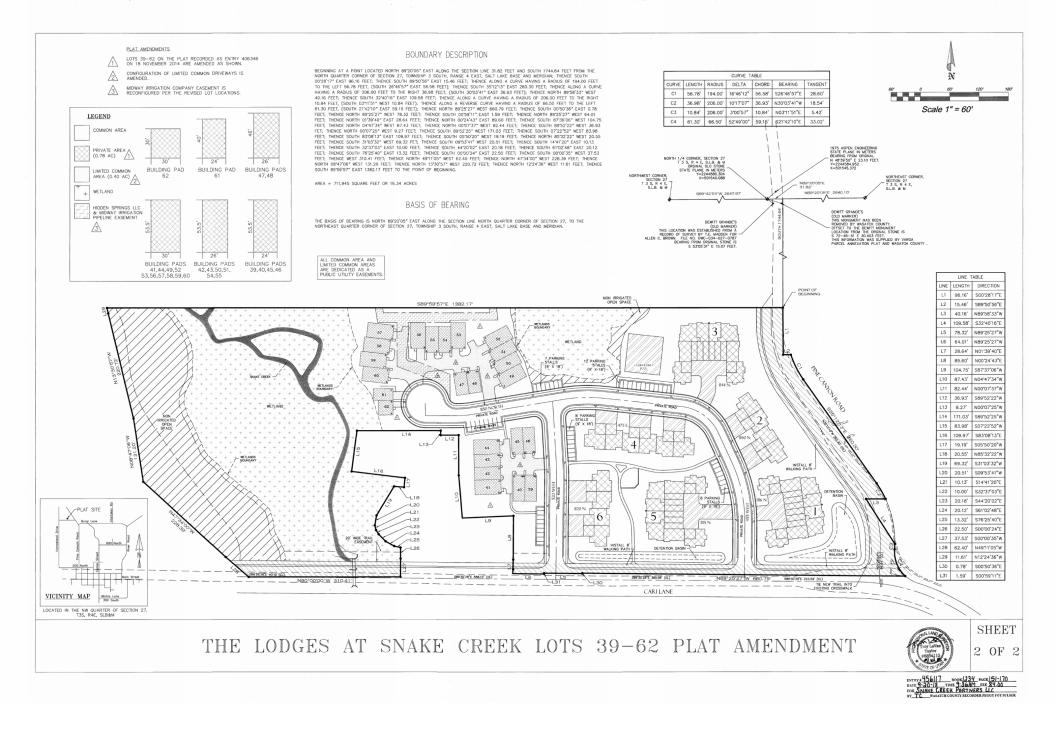

















ORDINANCE 2024-12

AN ORDINANCE APPROVING THE OLD TRACE HOLLOW ANNEXATION AND DESIGNATING ZONING TO APPLY TO THE ANNEXATION PROPERTY

WHEREAS, Title 10, Chapter 2, Part 4 of the Utah Code authorizes a municipality to annex unincorporated areas into the municipality; and

WHEREAS, on 29 February 2024, a petition was filed with Midway City to annex approximately 3.5 acres of land known as the Old Trace Hollow Annexation into Midway City; and

WHEREAS, the City has reviewed the annexation petition and has verified that it meets all applicable legal requirements; and

WHEREAS, on 6 August 2024, the Midway City Council held a duly noticed public hearing to receive public input on the proposed annexation; and

WHEREAS, the Midway City Council finds it desirable and in the public interest to approve the proposed annexation at this time.

NOW THEREFORE, be it ordained by the City Council of Midway City, Utah, as follows:

Section 1: The real property described in Exhibit A is hereby annexed to Midway City, Utah, and the corporate limits of the City are hereby extended accordingly.

Section 2: The real property described in Exhibit A shall be classified as being in the RA-1-43 zone, pursuant to the Midway City Municipal Code, and the official Zoning Map of Midway City shall be amended accordingly.

Section 3: The real property described in Exhibit A shall be subject to all laws, ordinances, and policies of Midway City.

Section 4: This Ordinance shall take effect as and when provided by Utah Code Title 10, Chapter 2, Part 4.

PASSED AND ADOPTED by the City Council of Midway City, Wasatch County, Utahthisday of2024.

Council Member Jeff Drury	
Council Member Lisa Orme	
Council Member Kevin Payne	
Council Member Craig Simons	
Council Member JC Simonsen	

APPROVED:

Celeste Johnson, Mayor

ATTEST:

APPROVED AS TO FORM:

Brad Wilson, City Recorder

Corbin Gordon, City Attorney

(SEAL)

STATE OF UTAH) :ss COUNTY OF WASATCH)

The foregoing instrument was acknowledged before me this ____ day of _____, 2024, by Celeste Johnson, who executed the foregoing instrument in her capacity as the Mayor of Midway City, Utah, and by Brad Wilson, who executed the foregoing instrument in his capacity as Midway City Recorder.

NOTARY PUBLIC

BOUNDARY DESCRIPTION